# INTEGRATED DEVELOPMENT PLAN

# 2010-2011



# **VISION**

"Provision of affordable and sustainable services above RDP standards"

# **MISSION**

"To provide essential, affordable quality services to communities efficiently and effectively in a transparent and accountable manner"

# **VALUES**

Integrity, Accountability, Equity, Transparency, Excellence and Trust

## **Contents**

FO	REWORD BY THE MAYOR	5
<u>1</u>	EXECUTIVE SUMMARY	<u> 7</u>
<u>A.</u>	PREPARATION PHASE: THE PLANNING PROCESS	<u> 8</u>
1.1		
2.	INSTITUTIONAL ARRANGEMENTS/ROLES AND RESPONSIBILITIES	8
3.	PROCESS OVERVIEW: STEPS AND EVENTS	
A)	COMMUNITY BASED PLANNING PRIORITIES	
в)	TURNAROUND STRATEGY	
C)	MEC COMMENTS 2009/2010 IDP ASSESSMENT REPORT	19
<u>2</u>	ALIGNMENT OF MOLEMOLE'S STRATEGIC OBJECTIVE WITH LOCAL GOVERNMENT 5 YEAR AGENDA .	19
<u>6.</u>	POLICY AND LEGISLATIVE FRAMEWORK	20
<u>7.</u>	PERFORMANCE MANAGEMENT SYSTEM	24
8.	Expanded Public Works Programme	24
9.	LIMPOPO EMPLOYMENT, GROWTH AND DEVELOPMENT STRATEGY (LEGDS)	
-		-
<u>10.</u>	NATIONAL SPATIAL DEVELOPMENT PERSPECTIVE (NSDP)	25
<u>11</u> .	MILLENNIUM DEVELOPMENT GOALS	25
<u>B.</u>	ANALYSIS PHASE: THE CURRENT SITUATION	26
1.	LOCATION OF MOLEMOLE	26
2.	DEMOGRAPHIC PROFILE	27
2.1	POPULATION DENSITY	27
2.2	Age and gender distribution	28
2.3	POPULATION PER RACE	29
2.4		
2.5	LEVEL OF EDUCATION	31
2.6		
2.7		
2.8		
2.9		
2.1	0 HIV/ AIDS PREVALENCE	35
<u>3</u>	SOCIAL ANALYSES	36

3.1		
3.2		
3.3		
3.4	SPECIAL FOCUS	. 37
<u>4</u>	ECONOMIC ANALYSIS	<u>. 38</u>
4.1	MACRO ECONOMIC INDICATORS	. 38
4.2	MOLEMOLE MUNICIPALITY'S ECONOMIC DEVELOPMENT	. 39
Орғ	PORTUNITIES	. 39
4.3	TOURISM	. 40
<u>5</u>	SPATIAL ANALYSIS	<u>. 40</u>
5.1	LOCATION	. 41
5.2	LAND USES	. 41
5.2	.1 RESIDENTIAL DEVELOPMENT	41
5.2	.2 Agricultural Development Zone	41
5.2	.3 COMMERCIAL / INDUSTRIAL DEVELOPMENT	41
5.3	HIERARCHY OF SETTLEMENT IN MOLEMOLE MUNICIPALITY	. 42
5.4	STRATEGIC DEVELOPMENT AREAS (SDA'S)AS PER MUNICIPAL SDF	. 42
5.5	Land Reform	. 43
5.6	Housing	. 45
<u>6</u>	ENGINEERING INFRASTRUCTURE ANALYSIS	<u>. 46</u>
6.1		-
6.2		
6.3		
6.4		
6.5		. 50
Z	PUBLIC TRANSPORT AND ROADS	<u>. 51</u>
7.1	Public Transport in Molemole municipality	. 51
7.2	ROAD NETWORKS	. 51
<u>8</u>	ENVIRONMENTAL ANALYSIS	<u>. 52</u>
8.1	Overview	52
8.2		
8.3		
8.4		
8.5		
8.6		
8.7		
9	INSTITUTIONAL ANALYSIS	. 55

9.1	Overview
9.2	COUNCILLORS
9.3	Administrative and organizational structures
9.4	POWERS AND FUNCTIONS
9.5	PUBLIC PARTICIPATION
9.6	POLICIES AND COMMITTEES
9.7	FINANCIAL VIABILITY
<u>10</u>	IN DEPTH GAP ANALYSIS
<u>11</u>	MUNICIPALITY PRIORITY ISSUES
<u>C.</u>	STRATEGIC PHASE
4.	DEVELOPMENTAL OBJECTIVES
5.	OBJECTIVES AND STRATEGIES FOR EACH PRIORITY ISSUE
<u>D.</u>	PROJECT PHASE
1.	CAPITAL INVESTMENT PLAN. PROJECTS BY MOLEMOLE MUNICIPALITY
2.	PROJECTS TO BE IMPLEMENTED BY MOLEMOLE MUNICIPALITY WITH OPERATIONAL BUDGET
3.	PROJECTS TO BE IMPLEMENTED BY CAPRICORN DISTRICT MUNICIPALITY
4.	PROJECTS TO BE IMPLEMENTED BY SECTOR DEPARTMENTS
<u>5.</u>	INTEGRATION PHASE
1.	OPERATIONAL STRATEGIES
2.	SPATIAL DEVELOPMENT FRAMEWORK
3.	MOLEMOLE MUNICIPALITY'S LAND- USE MANAGEMENT SYSTEM
4.	MOLEMOLE INTEGRATED ENVIRONMENTAL MANAGEMENT PLAN
<u>ANI</u>	NEXURES
Org	ANIZATIONAL STRUCTURE
Pro	JECT CAPITAL EXPENDITURE FOR 2010 TO 2011 FINANCIAL YEAR
Med	DIUM TERM EXPENDITURE FRAMEWORK 2010 - 2013

# FOREWORD BY THE MAYOR

The IDP for the financial year 2010/11 is the last to be reviewed by this council in its five year term This IDP will conclude the chapter which we opened in 2006. The development of the IDP is a legislative requirement. The following pieces of legislations were used to guide the write up of the IDP, namely, the Constitution of South Africa, Municipal Systems Act, Municipal Structures Act and Municipal Finance Management Act. The constitution of the Republic of South Africa requires local government to be developmental and democratic in the process of developing the Integrated Development Plan. This will determine or provide a measure to this council as to weather we have achieved what we set out as targets for our term of office.

We started our term of office as the second council after the first one which preceded the Transitional Phase. We were faced with many challenges which affected most of our communities, notably, basic services, e.g. water, sanitation and electricity. We tried with limited resources to address the backlogs even though we are still far from eradicating them. The IDP for 2010/11 will be the one that will help us to conclude the chapter we started in 2006.

The road that we traveled since 2006 towards better life and improved access to services for all our residents was not an easy one. It was a road which was mostly characterized by many divergent needs from different stakeholders and limited resources to address them. We identified the following projects through our consultative processes and managed to successfully implement them;

PROJECT	LOCATION	STATUS
Schoonveld Pre-School	Schoolveld Village	Completed
Madikana Pre-School	Madikana village	Completed
Ramatjowe Pre-School	Ramatjowe Village	Completed
Sefene Pre-School	Sefene Village	Completed
Eisleben Community Hall	Eisleben Village	Completed
Mogwadi Community Hall	Mogwadi town	Completion Stage
Ramokgopa/Eisleben tar road	Ramokgopa/Eisleben Villages	1 <sup>st</sup> phase in completion stage
Matipane/Madikana tar road	Matipane/ Madikana Villages	1 <sup>st</sup> phase in construction stage
Mogwadi traffic road	Mogwadi town	Completion stage
Mineral and Mining Scanning	Molemole Municipality	Completed
Valuation Roll	Molemole Municipality	Completed with challenges

The municipality is grant depended and as result struggled to raise financial resources needed to address most of the priority needs of the community We therefore embarked on three major project during the financial year 2008/09 namely; the road projects. The budget for this financial year 2010/11 is devoted to the completion of all capital projects The challenge we are having is that the budget is not enough to enable us to embark on phase two of the two district roads namely; Ramokgopa/Eisleben and Matipane/Madikana gravel to tar road projects.

We have managed to transform and re-engineer the administration of our municipality by ensuring that there are proper policies to guide us as and when we conduct business. We had challenges with regard to the resignation of some of our officials and some passed on leaving certain positions vacant. Our weakness was that we didn't replace most of our officials who resigned and passed on. This matter will be attended to in the financial year 2010/11.

We managed to improve the public consultation sessions with our communities and traditional leaders. We had regular contacts with all our stakeholders and involved them in the development of our IDP and other critical plans. The community of Molemole is at this stage able to understand what processes and procedures are followed in dealing with matters related to municipality. Most of our programmes are owned by the community. We hope that we have surpassed expectations in so far as service delivery is concerned. However the backlogs in terms of service delivery still persists especially in rural areas and in new settlement, for us to meet the millennium development goals and other national imperatives. The road ahead is still faced with many challenges, especially in terms of revenue enhancement, policy development and performance monitoring and evaluation. We have laid a solid foundation for the oncoming Council. I want to take this opportunity to thank the community of Molemole, notably, fellow Councilors, Ward Committees, CDW's, Traditional leaders, CBO's, NGO's, Religious formations, Social groups, Political Organizations and the community at large for having worked with us so well. The interactions we had had were useful, building, strengthening and engaging. Thank you all.

Clr Mohale M.M. Mayor: Molemole Municipality

# **1 EXECUTIVE SUMMARY**

Molemole Local Municipality is located in the North Eastern side of Polokwane (Limpopo Province). It is one of the five local municipalities that falls under Capricorn District which are Molemole, Aganang, Blouberg, Polokwane and Lepelle-Nkumpi. N1 road which links Molemole (Limpopo Province) to Zimbabwe passes through Machaka corridor. The Municipality consists of 13 wards.

According to census information (2001) of statistics South Africa, Molemole has a total population of 109.423 persons, with as average household size3,9 and a total of 27 889 households. However Molemole Local Municipality undertook a survey which estimates the population to be 107, 620 people in 2007. The majority of the population, about 52,7%, in Molemole Municipality comprise of children under the age of 20 and 6,6% is made up of the elderly.

The male/female ratio according to census 2001 is 1:36 which indicate a high male absenteeism. This suggests that a significant number are working in other provinces such as Gauteng. This means that a significant proportion of the population is dependent on the income generated by others. About 54,6% of the total population are unemployed, according to census 2001. It is evident from Molemole survey 2007 that 46% of the households in Molemole receive less that R1100 income per month. It follows therefore that almost half of the total households in the municipality quality for municipal indigent services discounts, that is, free basic service.

The municipality is also faced with severe financial constraints to be able to deliver on essential services. About 76% of the populations have access to water and infrastructure for water provision within at least 200 meters from the dwelling units. The lack of reliable water source within Molemole makes it difficult to provide water on a sustainable basis. The municipality relies entirely in ground water for its water supply for primary and agricultural use. Only 20% of the households have access to access to acceptable levels of sanitation or at least a VIP toilet on site. About 83% of the household do not have access to refuse removal. The majority of Molemole Municipality population, about 75%, uses electricity as a form of energy. A fairly large part of Molemole Municipality has been subjected to land claims. About 833 square kilometers of land is under claim, constituting 25% of the municipal area land development and Land Use Management is hindered by the different types of legislation used in different areas and town/settlements.

The municipality has a high potential in economic development especially agricultural development in Mogwadi (tomatoes and potatoes), game farming, forestry (Morebeng) mineral development, tourism (along N1 corridor and Tropic of Capricorn needle.

The new developmental role for municipalities encompasses a much more strategic, innovative, and multisectoral involvement in infrastructure, economic and social development. When Molemole's IDP was first adopted in 2002 less than 20% of the population had access to water, 5% had access to sanitation, no roads were regravelled, 30% were employed and we had 1 health centre. The previous council worked tirelessly to bring basic services to our people. Today 65% of our population have access to water at above RDP level, 20% have access sanitation, regravelled, 35km, 45% are employed, 70% have electricity and we have 1 hospital, 6 clinics and 2 mobile clinics.

It is the objective of the new council to provide affordable and clean potable water to 90% of the population by 2009, to also provide 55% of the population with access to sanitation, to tar 5 access roads, however prioritize the following: road between Eisleben and Mokomene, Mohodi – Matipane road N1 and Makgato, to reduce unemployment by 10% on yearly basis. It is our wish to build 1 health centre and 6 clinics by 2011 and also intend to build 2 police stations.

One of our objectives is to strive for good financial management, revenue collection, increase infrastructure tax base and improve the local economic development. The Municipality has embarked on a road to implement the Employment Equity Act targets, skills development plan, and recruitment plan which is fair, just and transparent. Projects are undertaken in line with the objectives and the agreed strategies, within the resources frames (financial and institutional) and within legal requirement. It is thus important to link IDP, budget and implementation. The municipality has also adopted and integrated monitoring and Performance Management System, which has as its premise the integrated development planning and espouses performance indicators .This system, is based on projects related indicators, output targets and activity-related milestone.

# A. PREPARATION PHASE: THE PLANNING PROCESS

## 1.1 INTEGRATED DEVELOPMENT PLANNING

The IDP is a process through which municipalities prepare a strategic development plan for a five year period. The IDP is the principal strategic planning instrument that guides and informs all planning, budgeting, management and decision – making in a municipality. It is a tool used in bridging the gap between the current reality and the vision of satisfying the needs of the whole community in an equitable and sustainable manner. Integrated Development Planning will enable municipalities to develop strategic policy capacity to mobilize resources and to target their activities. In practice the IDP is a comprehensive strategic business plan for the municipality over the short and medium term.

The constitution of South Africa, 1996, puts into place a new dispensation, recognizing government as comprising of 3 distinctive spheres, namely the national, provincial and local spheres. Each of the three spheres of government has specified roles, powers and functions. Local government, in the form of municipalities, is a key role player in the development process of the country. Municipalities use integrated development planning as one of the key tools in enabling them to cope with their new developmental role. Integrated development planning is a core function of municipalities, which will culminate in decision on issues such as poverty eradication, municipal budgets, land management, local economic development, job creation and the promotion of reconstruction and development in a strategic manner.

The IDP is compiled in terms of section 36 of the municipal systems act (32 of 2000), through which a municipality prepares and adopts a five year strategic development plan, highlighting the short, medium and long term goals. The IDP process requires a development of a vision through an assessment of current realities through a combination of the PEST and a SWOT analysis. The benefit of integrated development planning lies in the formulation of focused plans based on the development priorities and intervention, which aims at maximizing the impact of scarce resources.

# 2. INSTITUTIONAL ARRANGEMENTS/ROLES AND RESPONSIBILITIES

It is a pre-requisite of the IDP processes that all role players are fully aware of their own and other role players' responsibilities in advance. The following roles and responsibilities can be identified:

Molemole Municipality's council role is to prepare and adopt a 5 year IDP document, which will guide and informs all planning and development.

Capricorn District Municipality's role is to provide support to its local's and facilitate the compilation of a framework which will ensure both coordination and alignment.

The provincial sphere of government's role is to provide financial support through sector departments, to monitor IDP process province-wide and to facilitate horizontal alignment of the IDP's of the district.

The role of the national sphere of government is to issue legislation and policy in support of the IDP's.

Molemole residents/community and stakeholders (civil society) including traditional leaders. Their role is to represent interests and contribute knowledge and ideas in the planning process by participating in IDP Rep Forums and conducting meeting with communities to prepare for relevant planning activities.

STRUCTURE(S)	ROLE AND	COMPOSITION
PERSONS	RESPONSIBILITIES	
1. Council	Final adoption of the IDP	Council
	Consider and adopt the IDP framework and process plan,	Council
	budget and annual service delivery plan	
	Traditional leaders form part of council	
2. Exco	Make recommendation to the council regarding the Action	Executive committee
	plan and the IDP.	
3. Municipal Manager/	Responsible and accountable to the IDP process.	Municipal Manager/ IDP
IDP Manager	Chair the IDP steering committee meetings.	Manager
	Offer strategic guidance and management to the review	
	process.	
	Ensure that the implementation takes place within the	
	available resources.	
	Ensure that all relevant stakeholders are approximately	
	involved.	
IDP steering committee	Support the IDP Manager in driving the IDP process.	Municipal manager
	Consider and Comments on inputs and new information.	Head of Departments
	Make content recommendation.	Divisional heads
	Monitor, Evaluate progress and provide feedback	
	Provide technical guidance to the IDP.	
IDP Representative	Represent the interest of the constituencies in the IDP process	All stakeholders within
Forum	Ensure communication between all stakeholders through	the municipality, such as
	public participation to inform the planning process	Traditional Authorities,
	Provide planning information	CBO's, NGO's,
	Assist in project and budgeting linkages	Parastatals, Government
		Departments'
Ward committee	Represent the interest of the community within the ward	
	Support the entire IDP process	

Table A. 1. The role and responsibilities in the IDP Review.

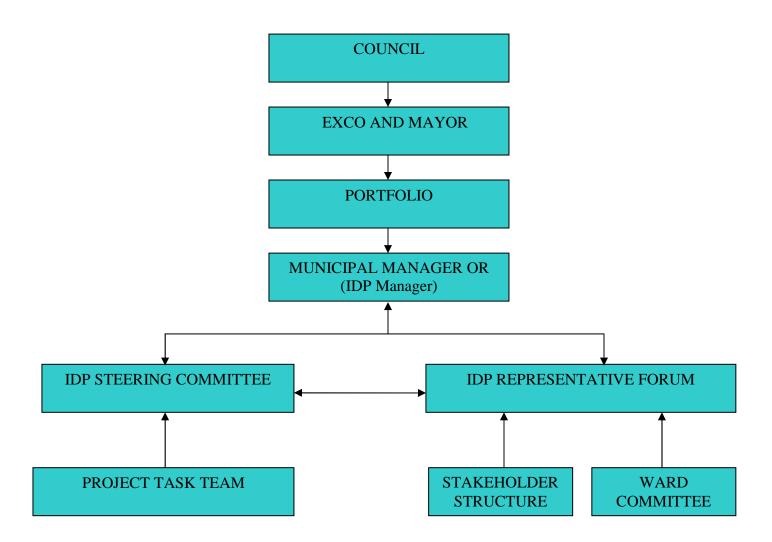


Figure 1. Molemole Institutional arrangement

# 3. PROCESS OVERVIEW: STEPS AND EVENTS

### i. OVERVIEW

Molemole Municipality's review process is undertaken annually on an ongoing basis therefore providing a framework for forward planning. The review process is informed by changing circumstances in terms of service delivery. The review is also undertaken annually in accordance with the municipality's assessment of its performance measurements in terms of section 41. The Municipality may also amend its integrated development plan in accordance with a prescribed process.

The IDP is reviewed in terms of a process plan which is aligned to the District framework. The process plan outlines how the municipality will undertake the review process. It also ensures alignment with the District IDP and other local municipalities in the District, organizational arrangements, mechanism for public participation and set time frames for review activities.

### ii. IDP REVIEW ACTIVITIES/PROCESS

The IDP review process follows five critical phases, namely, analysts, strategies, projects, integration and approval phases. It is imperative that the review process consider the MEC's comments based on the IDP assessment findings. The review process also involves conducting an analysis of the socio-economic status, developing strategies to address community priority needs, formulate projects within the priority areas identified, integration of plan from different sectors within the municipal area culminate into approval of these plans by the municipal council as well as other stakeholders. Consultation with stakeholders through public participation meetings, the IDP representative forum and management committee form an important part of the review process.

The Municipality formulated and adopted an IDP/Budget schedule to serve as a guide to all activities related to the review process

Activity	Date	Responsibility
Approval of IDP/Budget process plan	September 2009	Council
Review 2008/09 organizational performance on IDP/Budget	21 October 2009	Management
CBP Appointment of ward facilitators	29 October 2009	IDP Manager
Training of ward facilitators	19 October – 23 Oct	IDP Manager
Finalise analysis, project phase and priority areas in terms of the IDP process plan	3 Nov 2009	Municipal Manager
CBP Implementation (phase 2) ward 1,3,4,6,7,8 &12	30 Nov – 4 Dec 2009	IDP Manager
Departmental 2009/2010 budget submission income and expenditure	28 Nov 2009	All departments
Submission by departments for budget adjustment	12 Dec 2009	All departments
Consider budget adjustment	9 Jan 2010	Exco & Management
Approval of budget adjustment	31 March 2010 Council	Council

Activity	Date	Responsibility
Tabling of budget review IDP, Draft SDBIP	31 March 2010	Council
IDP Steering committee	Monthly	Municipal Manager
IDP Representative Forum	27 Jan 2010 – 18 May 2010	Mayor
IDP/Budget public participation	Wards: 1,2,3,4&8 Date 28/04/10 Wards:5,6,7&9 Date 29/04/10 Wards:10,11,12&13Date 30/04/10	Management
Publish and distribute budget and IDP	25 March 2010	Management
Invitation of comments on the IDP/Budget	20 Aprl2010 to 20 May 2010	Management
Consider inputs made by the community	25 May 2010	Budget portfolio committee and council
Strategic planning	14-16 May 2010	Municipal Manager
Consideration of 2 <sup>nd</sup> draft budget/IDP	26 May 2010	EXCO
Approval of IDP/Budget	31 May 2010	Council
Submission of approved IDP to MEC for local government	14 June 2010	Municipal manager
SDBIP submitted to the Mayor	15 June 2010	Municipal Manager
Approval of SDBIP	28 June 2010	EXCO
Approval of performance agreement	28 June 2010	EXCO
Submission of approved budget to National and province treasury of SDBIP	30 June 2010	Municipal Manager
Publication of SDBIP	10 July 2010	Management

### iii. GAPS IN THE REVIEW PROCESS

- Non adherence to IDP/Budget process plan
- Poor engagement of sector department with the IDP process.
- Inadequate financial resources for the implementation of the IDP
- Lack of monitoring of the implementation of the IDP.

### 4. SELF ASSEMENT OF THE PLANNING PROCESS

A number of training sessions for both councillors and officials were conducted which proved to be empowering. Both the councillors and officials are able to contribute meaningfully to the development of the IDP.

The municipality held a series of public participation meetings. More than 2000 people attended the ward based meetings and the IDP representative introduced. The municipality also introduced Community Based Planning in order to maximize participation by ordinary communities. This bottom-up planning approach accords people the opportunity to express their needs CBP is designed to promote community action and make the Integrated Development Plan of the municipality.

### Successes

There was a generally high turnout and participation to all planning session by community members.
 Community Based Planning has given an opportunity to communities to engage in own planning budgeting.

and

### Challenges

- $\checkmark$  Poor attendance by communities in some wards.
- ✓ Lack of sufficient human resources, that is, municipal officials to facilitate the CBP process.

## a) COMMUNITY BASED PLANNING PRIORITIES

Community Based Planning was successfully implemented in all the wards of Molemole municipality and the following priority issues were agreed upon:

### Secure living conditions

- Water
- Sanitation
- Roads
- Electricity
- Housing

### **Financial Security**

- LED
- Water
- Sanitation
- Roads
- Education and skills
- Healthy lifestyle

### **Educated People**

- Education services
- Skills development services
- Jobs and dignity

### **Good Governance**

- Institutional Development
- Public participation
- Revenue generation

### Dignity

- Environment and Waste Management
- Sanitation
- Education

- Access to land
- Sports, Arts and culture
- Safety and security
- Environment and waste management
- Health facilities
- Sanitation
- Water
- Roads
- HIV/AIDS

# b) TURNAROUND STRATEGY

Municipalities in South Africa have contributed significantly to the achievement of a number of social and economic development advances since the advent of new democratic municipal dispensation in December 2000. The majority of our residents have increased access to a wide range of basic services and more opportunities have been created for their participation in the economy. However, a number of service delivery and governance problems have been identified.

The municipality has been identified as a pilot for the turnaround strategy. A number of meetings were convened in order to come up with the turnaround, as shown below:

Outcomes	Current baseline		Pre 2011 activities	Post 2011	Responsible
		Outputs		activities	Department
	Ь	nstitutional transformation and	l good governance		
	Manager Community Services is also Acting Municipal Manager. LEDP Manager doubles as Acting Technical Service Manager. Absence of middle management at Technical Department. The Internal Auditor position is vacant.	Speedy appointment of the Municipal Manager and Technical Service Manager. Middle Management post, including the position of Internal Auditor.	Fully staffed departments to ensure optimal performance.	Fill all middle management positions in Technical Services. Ensure that all vacant positions in the IDP unit are funded and filled.	Corporate Services
Improved relations among the troika to ensure good governance.	Limited communication among the troika.	Harmonious interaction between the Troika members.	Management to support the troika by coming up with a programme to regularize the engagements by June 2010	Continued support of the troika.	Municipal Manager

Outcomes	Current baseline	Outputs	Pre 2011 activities	Post 2011	Responsible
				activities	Department
Labour	There is a general disciplinary	Functional Local Labour	Workshop on Code of	Include labor	Corporate
Relations: a	problem of employees and the	Forum (LLF).	Conduct to be conducted.	relations matters	Services
sustainable,	implementation of labour	Compliance to all labour	HOD's to instill discipline	as a key	
healthy	relations plans.	relations regulations and	among the staff members.	performance	
employment		legislation.	Labour Relations Officer	indicator for	
relations.			to assist management with	Section 57	
			facilitation of workshops	Managers and	
			on code of conduct by	line manager's	
			September 2010	annual	
				performance by	
				July 2010	
Public	No support staff to the Speaker's	Speaker's office fully staffed	Expedite employment of	Ensure ward	Corporate
Participation	office.	with personnel dealing with	support staff for the	committees	Services
: Ensure		public participation matters.	Speaker's office by	functionality	
that			September 2010	presentation.	
communitie					
s and other					
interest					
groups fully					
participate					
in IDP					
processes.					M · · 1
Improved	No formalized public	Effective communication and	Designate an official to	Continue with	Municipal
communicat	participation and communication	flow of information.	record all imbizos.	the activity.	Manager
ion and	processes, both internally and	Standard's time of Internal			
public	externally.	Standardization of Internal			
participation		Memoranda.			

	LOCAL ECO	NOMIC DEVELOPMENT ANI	D PLANNING		
Outcomes	Current baseline	Outputs	Pre 2011 activities	Post 2011 activities	Responsible Department
Increased economic growth and developmen t.	No Local Economic Development (LED) strategy.	Approved and adopted LED strategy.	Economic potential analysis study September 2010	Implementation of LED programmes and projects	LEDP
Increased economic growth and developmen t	No allocation.	Number of projects funded by the municipality	Budget allocation of identified projects by June 2010	Monitoring and evaluation	LEDP
Improved service delivery	No funding	Value of investment in LED projects	Prepare bankable projects or business cases	Host investor conference or summit for Molemole Municipality.	LEDP
		FINANCIAL VIAB	ILITY		
Revenue enhancemen t	Revenue enhancement strategy developed but not yet implemented.	Review of the present strategy	Extend services including rating to rural communities by September 2010 Inclusion of business properties in villages in the supplementary valuation roll by Dec 2010	Data cleansing Review and implementation of revenue enhancement strategy.	Budget and Treasury

Debt	Integrity of information is	Reduction of debt account by	Public awareness for	Continues with	Budget and
management	inadequate.	20%.	service payment by	debt reduction.	Treasury
-	_		August 2010.	The target is	
			Appointment of debt	50%.	
			collectors by September		
			2010.		
			Revisit public consultation		
			for MPRA by June 2010.		
			Debt recovery from		
			government June 2010		

Outcomes	Current baseline	Outputs	Pre 2011 activities	Post 2011	Responsible
Cash-Flow Managemen t.	Poor cash-flow management as budget is not spent as approved Weak Internal Controls and Oversight Role by council on financial matters. Bank reconciliations poorly done. Unauthorized expenditures.	A reconciled cash-flow by June 2010.	To enforce internal control measures by June 2010. Development and Implementation of cash management policy September 2010. Provincial Treasury to improve monitoring processes. Council to improve oversight role. Monthly bank reconciliations. Deal with the system and staff.	activities Continue with activities.	Department Budget and Treasury
Repairs and maintenance provision.	No repair and maintenance plan. Ageing infrastructure challenge. Insufficient budget for maintenance.	Plan to be drawn by May 2010.	Develop maintenance plan to inform the budget requirements by August 2010.	Finalization and implementation of plan.	All Departments
Clean Audit.	Disclaimer status currently, issues: property Plant Equipment, Record Keeping; Bank recon not reconcile; insufficient supporting documents. Action plan not yet in place.	Action plan to be developed.	Action plan to be developed and implemented by June 2010	Continue the activity.	Budget and Treasury

# c) MEC COMMENTS 2009/2010 IDP ASSESSMENT REPORT

Molemole Municipality considered the MEC's comments and resolved to develop an action plan to address issues raised by the report.

The following actions and planned interventions are to be undertaken in response to the IDP Assessment report:

- Develop sector plans, namely, LED strategy, Institutional Development plan, 5 year Investment plan, Infrastructure Investment plan, Performance management plan and Indigent policy.
- To review the SDF and strengthen the IGR forums

# 2 Alignment of Molemole's strategic objective with local government 5 year agenda

Molemole Local Municipality has aligned its strategic objectives with local government 5 year agenda which outlines the following as key performance areas:

### KPA1: Municipal Transformation and organizational development

- Organizational design
- Management
- Employment Equity
- Performance Management System
- Integrated Development Planning

### **KPA2: Basic Service Delivery**

- Water services
- Sanitation services
- Energy Services

Refuse Removal

Roads Infrastructure

### **KPA3:** Local Economic Development

- Poverty eradication
- Spatial Planning
- Tourism

### **KPA4:** Municipal Financial Viability and Management

- Revenue Generation
- Asset Management
- Valuation Roll

### **KPA5:** Good governance and Public Participation

- Public participation
- Ward committees

- Community Facilities
- Environmental Health Services
- Housing
- Environmental Management
- SMME Development
- Agricultural Development

• Institutional arrangements

### **KPA6: Spatial Planning and Land Use**

- Eradication of apartheid space
- Equitable access to land
- Ensure full ownership and rights in land especially for the marginalised groups
- Reverse disorderly spatial patterns
- Promote integrated land use management
- Identify spatial priorities and places where public-private partnerships are possible

# 6. POLICY AND LEGISLATIVE FRAMEWORK

Integrated Development Planning (IDP) is a management tool for assisting municipalities in achieving their developmental mandates. Every municipality is required by law to develop and adopt its IDP through the legal framework provided.

### The following pieces of legislations outline the development and implementation of the IDP:

### 6.1 Constitution of the Republic of South Africa 108 of 1996

Section 151 of the Constitution, states that developmental local government should make provision for a democratic and accountable government for communities. To ensure the provision of services to communities in a sustained manner, in order to promote social and economic development. Local government must promote a safe and healthy environment and encourage community involvement in matters of local government such as municipal roads and municipal parks and recreation.

Section 152 of the Constitution, mandates that local government should provide democratic and accountable government for local communities. It should ensure the

provision of services to communities in a sustainable manner as well as encourage the involvement of communities and community organizations in matters of local government. Section 153 of the Constitution, states that each municipality should structure and manage its administration, budgeting, and planning processes to give priority to the basic needs of the community and to promote the social and economic development of the community. Municipalities should participate in national and provincial programmes and infrastructure development programmes. Section 153 of the Constitution also encourage municipality to involve communities in the affairs of municipalities.

### Sec 24 of the constitution says that everyone has the right –

- (a) to an environment that is not harmful to their health and their well-being;
- (b) to have the environment protected, for the benefit of present and future generations, through reasonable legislative and other measures that
  - (i) prevent pollution and ecological degradation
  - (ii) promote conservation, and
  - (iii) Secure ecologically sustainable development and use of natural resources while promoting justifiable economic and social development.

### 6.2 Development Facilitation Act 65 of 1995

The development Facilitation Act (DFA) has formalized the restructuring of urban settlements and planning in South Africa. The aim of the DFA has been to expedite land development projects and to promote efficient and integrated land development. It is aimed at concluding the Reconstruction and Development Planning Programme and to a certain extent replaces the RDP. The Act contains general principles for land development. It provides that the municipalities must prepare the Land Development Objectives (LDOs) on an annual basis. The regulations all contain stipulations on public participation, meaning that the people should be involved in matters of land development in their areas. The LDOs deals with how people will gain access to basic services and the standard of the services. Since the inception of the IDPs the land development objectives are addressed the Spatial Development Framework (SDF), which should form part of the sector plans in the Integrated Development Plan. Section 2 of the Act, stated that development initiatives are necessary for promoting integration respect of social, economic institutional and physical aspects of development, promoting development of employment in rural and urban areas, promoting development of localities that are nearer to residential and employment opportunities, optimizing the use of existing resources, discouraging urban sprawl and contributing to more compact cities and towns.

### 6.3White Paper on Transforming Public Service Delivery (Batho Pele White Paper of 1997)

The paper flows from the White Paper on the Transformation on Public Service (1995). In terms of the White Paper, transforming service delivery is identified as one of government's priority areas. The White Paper is primarily about *how* public services are provided, and especially about the efficiency and effectiveness of the way in which services are delivered. It "seeks to introduce a fresh approach to service delivery, and approach which puts pressure on systems, procedures, attitudes and behaviour within the Public Services and reorients them in the customer's favor, and approach which puts the people first".

The introduction of the concept of Batho Pele, which means putting people first, provides the following eight service delivery principles in and attempt to ensure that the people, as customers to public institutions come first. Furthermore, the adoption of the concept "Customer" implies:

Listening to their views and taking account of them in making decisions about what service are to be provided;

Treating them with consideration and respect;

Making sure that the promised level and quality of service is always of the highest standard, and Responding swiftly and sympathetically when

standards of service fall below the promised standards.

In giving effect to the notion of treating the recipients of government services as customers, the White Paper articulates that public sector, including the local government sphere, should be governed by the following ethos (principles).

Consultation: Citizens should be consulted about the level and quality of the public service they receive and wherever possible, should be given a choice about the services that are often.

Service Standards: Citizen should be told what level and quality of public services they would receive so that they are aware of what to expect.

Access: All citizens should have equal access to the service to which they are entitled.

Courtesy: Citizens should be treated with courtesy and consideration.

Information: Citizens should be given full, accurate information about the public services they are entitled to receive.

Openness and transparency: Citizens should be told how the national and provincial departments are run, how much they cost, who is in charge.

Redress: If the promised standard of service is not delivered, citizens should be offered and apology, a full explanation and a speedy and effective remedy: and when complaints are made, citizens should receive a sympathetic positive response.

Value for Money: Public services should be provided economically and efficiently in order to give citizens the best possible value for money.

### 6.4 White Paper on Local Government 1998

The White Paper on Local Government (1998) views the Integrated Development Planning as a way of achieving developmental government. The Integrated Development Planning intends to:

Ensure integration between sectors with local government;

Enable alignment between provincial and local government and

Ensure transparent interaction between municipalities and residents, making local government accountable. (RSA, 1998: 18).

### 6.5Municipal Systems Act 32 of 2000

The Act regulates the Integrated Development Planning. It requires the municipality to undertake developmentally oriented planning so as to ensure that it strives to achieve the object of local government set out in sections 152 and 153 of the Constitution. Section 25 (1) requires the Municipal Council, within a prescribed period after the start of its elected term, to adopt a single, inclusive and strategic plan for the development of the municipality which:

- Links integrates co-ordinates and takes into account proposals for the development of the municipality:
- aligns the resources and capacity of the municipality with the implementation of the plan;
- forms the policy framework and general basis on which annual budgets must be based;
- complies with the provisions of Chapter 5, and
- is compatible with national and provincial department plans and planning requirements binding on the municipality terms of legislation.

Section 26 of the Act further outlines the core components of the integrated development plan of the municipality. It requires the integrated development plan of the municipality to reflect:

• The municipal council's vision for the long term development of the municipality with special emphasis on the municipality's most critical development and internal transformation needs; The paper establishes a basis for developmental local government, in which, "local government is committed to working with citizens and groups within the community to find sustainable ways to met their social, economic and material needs and improve the quality of their lives". It also encourages public consultation in policy formulation and in the monitoring and evaluation of decision-making and implementation through the following mechanisms:

- An assessment of the existing level of development in the municipality, which must include and identification of communities which do not have access to basic municipal services;
- The council's development priorities and objectives for its elected term;
- The council's development strategies which must be aligned with any national or provincial sector plans and planning requirements biding on the municipality in terms of the legislations;
- A spatial development framework which must include the provision of basic guidelines for a land use management system of the municipality.
- The council's operational strategies;
- Applicable disaster management plan;
- A financial plan, which include budget projection or at least the next three years, and
- The key performance indicators and performance targets determined in terms of section 41.

# 6.6 Municipal Finance Management Act 56 of 2003

Municipal Finance Management Act 56 of 2003 was promulgated to secure sound and sustainable management of the financial affairs of municipalities and other institution in the local sphere of government. The Act provides a mandatory provision that relate to financial and performance management. Section 2 of the Act stipulates that the object is to ensure sound and sustainable management of the financial affairs of the local government institutions to which this Act applies by establishing norms and standards for:

- Ensuring transparency, accountability and appropriate lines of responsibility in the fiscal and financial affairs of municipalities and municipal entities.
- The management of revenues, expenditures, assets and liabilities and the handling of financial dealings, budgetary and financial planning processes.
- The coordination of those processes with those of the other spheres of government,
- Borrowing
- Supply chain management, and
- Other financial matter.

### 6.7 Traditional Leadership and Governance Framework Amendment Act 41 of 2003

This Act stipulates the role of the traditional leadership in the democratic and co-operative governance. The Act envisages and active involvement of the traditional leadership in the formulation and the implementation of the integrated development plans. Sections 4 of the Act provides for the establishment of traditional councils that should:

Support municipalities in the identification of community needs;

Facilitate the improvements of the traditional community in the development or amendment of the integrated development plan of a municipality in whose area that community resides;

Participate in the development of policy and legislation at the local level, and

Promote the ideals of co-operative governance, integrated development planning sustainable development and service delivery to promote indigenous knowledge systems for sustainable development

Section 5 (2) of the Act affairs that any partnership between a municipality and a tradition council must:

Be based on the principles of mutual respect and recognition of the status and roles of the respective parties, and Be guided by and based on the principles of cooperative governance.

### 6.8 Inter-governmental Relations Framework Act 13 of 2005

The act is a response to the limit successes in the alignment efforts among the three spheres of government. The act creases a framework to support intergovernmental cooperation and coordination as required by the Constitution. It provides for the obligation of all spheres to participate in the planning processes of the municipality and in turn allow their own planning processes to be influenced by the municipal IDP. Municipal IDPs are regarded as important planning frameworks to integrate both the national and provincial programme in specific local area. The municipality is participating in the district planning forum as well as in the Premier's intergovernmental forum. The participation is aimed at ensuring proper alignment and coordination between local plans. The Act establishes structures and processes that enhance intergovernmental planning and monitoring processes for local, provincial and national spheres of governance.

### 6.9 National Environmental Management Act (Act 107 of 1998).

Section 2 of NEMA contains important and extensive National Environmental Management Principles, which apply to the 'actions of all organs of state that may significantly affect the environment'. These principles must guide decisions under NEMA or any statutory provision concerning the protection of the environment.

#### 6.10 National Environmental Management Act: Air Quality Act (Act 39 of 2004)

According to the Act, the national, provincial environmental departments and local authorities are separately and jointly responsible for the implementation and enforcement of various aspects of the Air Quality Act. Each of these spheres of government is obliged to appoint an air quality manager and to co-operate with each other and co-ordinate their activities through mechanisms provided for in the National Environmental Management Act.

#### 6.11 National Environmental Management Act: Waste Act (Act 59 of 2008)

In fulfilling the rights contained in section 24 of the Constitution, the State, through the organs of state responsible for implementing this Act, must put in place uniform measures that seek to reduce the amount of waste that is generated and, where waste is generated, to ensure that waste is re-used, recycled and recovered in an environmentally sound manner before being safely treated and disposed of.

### 6.12 Local Agenda 21 (LA 21)

Local Agenda 21 also provides a framework for implementing these constitutional duties of local government. One of the key principles of Local Agenda 21 is integration of ecological thinking into all social and economic planning. This was also recognized by the Reconstruction and Development Programme (RDP), which stated that, "Development strategies must incorporate environmental consequences in the course of planning".

The above necessitates integration of environmental issues in our IDP.

# 7. Performance Management System

A municipality's Performance Management System entails a framework that describes and represents how the municipality's cycle and processes of performance, planning, monitoring, measurement, review, reporting and improvement will be conducted, organized and managed, including determining the roles of the different role-players. It is critical that political leadership, managers and staff be involved in ensuring that the municipality embraces performance management practices in the development and implementation of IDP. The following factors needs to be taken into consideration when starting to implement the IDP:

- Plan for performance by clarifying objectives and outputs to be achieved;
- Clarify performance expectation by setting standards and targets for each indicator to assess and evaluate performance in practice;
- Monitor, measure, assess and evaluate performance, and
  - Link strategic priorities, goals and objectives agreed in the IDP by:
    - Enabling staff to understand how their job contributes to the aforementioned;
      - Ensuring resources are directed and used in efficient, effective and economic ways by each person in the municipality
      - o Including communities and other stakeholders; decision-making, monitoring and evaluation;
      - o Learning from experience and use it to continuously improve what's achieved, and
      - Maintaining transparency and accountability and promoting governance articulated in the Batho Pele principle.

# 8. Expanded Public Works Programme

The municipality resolved to embark on intensified expanded programme through its short –to – medium budget term. The aim of the programme is to alleviate and reduce unemployment and also provide training to employees. EPWP puts a lot of emphasis on learnerships.

# Limpopo Employment, Growth and Development Strategy (LEGDS)

The LEGDS is an indicative plan which espouses sustainable development. The vision and strategy focus on the five year period. All communities within Limpopo, including government at every level, business, and organized labour and civil society have indispensable contributions to make towards accelerated development.

### The LEGDS is premised on the following programmes:

- Creation of decent work and sustainable livelihoods
- Improving the quality of life
- Rural development and food security,
- Raising the effectiveness and efficiency of government

# **10.** National Spatial Development Perspective (NSDP)

The NSDP is an initiative driven by the Presidency which seeks to eradicate the damage brought by decades of colonial and apartheid manipulation of settlement patterns and economic activity in South Africa. The NSDP provides a framework for deliberating the future development of the national space economy and recommends mechanisms to bring about optimum alignment between infrastructure investment and development programmes within localities.

In order to contribute to the broader growth and development policy objectives of government; the NSDP put forward a set of normative principles:

- **Principle 1**: Rapid economic growth that is sustained and inclusive as a pre- requisite for the achievement of other policy objectives, among which poverty alleviation is key.
- **Principle 2:** Government has a constitutional obligation to provide basic services to all citizens, e.g. water, energy, health etc.

# 11. Millennium Development Goals

The United Nations Millennium Declaration committed global heads of States to making the right to development a reality for everyone and to freeing the entire human race from want. The objective of the Declaration is to promote a comprehensive approach

- **Principle 3:** Government spending on fixed investment should be focused on localities of economic growth and economic potential in order to gear up private sector investment, to stimulate sustainable economic activities'
- **Principle 4:** Efforts to address past and current social inequalities should focus on people not places. In localities where there are both high levels of poverty and demonstrated economic potential, this could include fixed capital investment beyond basic services to exploit the potential of these localities.
- **Principle 5:** In order to overcome the spatial distortions of apartheid, future settlement and economic development opportunities should be channeled into activity corridors and nodes that are adjacent to or that link the main growth centres. Infrastructure investment should primarily support localities that will become major growth nodes in South Africa

and a coordinated strategy, tackling many problems across a broad front. The Millennium Declaration signed by world leaders of 189 countries in 2000, established 2015 as the deadline for achieving most of the millennium development goals. South Africa adopted vision 2014 which is derived directly from the United Nations Millennium Goals. Vision 2014 outlined the following:

Reduce unemployment by half through new jobs, skills development, assistance to small businesses, opportunities for self- employment and sustainable community livelihoods.

Reduce poverty by half through economic development, comprehensive social security, land reform and improved household and community assets.

Provide the skills required by the economy, build capacity and provide resources across society to encourage self employment with an education system that is geared for productive work, good citizenship and a caring society.

Ensure that all South Africans, including, especially the poor and those at risk – children, youth, women, the aged and people with disabilities- are fully able to exercise their constitutional rights and enjoy the full dignity of freedom.

Compassionate government service to the people, national, provincial and local public representatives who are accessible, and citizens who know their rights and insist on fair treatment and efficient service.

Massively reduce cases of TB, diabetes, malnutrition and maternal deaths, and turn the tide against HIV and AIDS, and, working with the rest of Southern Africa, strive to eliminate malaria, and improve services to achieve a better national health profile and reduction of preventable causes of death, including violent crime and road accidents.

Significantly reduce the number of serious and priority crimes as well as cases awaiting trial, with a society that actively challenges crime and corruption, and with programmes that also address the social roots of criminality.

Position South Africa strategically as an effective force in global relations, with vibrant and balanced trade and other relations with countries of the South and the North, and in an Africa that is growing, prospering and benefiting all Africans, especially the poor.

# **B. ANALYSIS PHASE: THE CURRENT SITUATION**

# 1. Location of Molemole

Molemole Municipality is located within the Capricorn District Municipality which is in the Limpopo Province, also located about 60km north of Polokwane. Molemole Municipality's head office is situated in the town of Mogwadi, formerly known as Dendron.

Molemole Municipality covers an area of 3,347 km<sup>2</sup>. The municipality is bordered to the south by Polokwane Municipality, to the North West by Blouberg Municipality, to the south east by greater Letaba Municipality and to the north by Makhado Municipality. Molemole Municipality forms part of the five municipalities that makes up Capricorn District Municipality, namely, Blouberg Municipality, Aganang Municipality, Lepelle-Nkumpi Municipality and Polokwane Municipality.

One national road, the N1 crosses through the municipal area linking Molemole with Zimbabwe to the north. The provincial road P94/1 (R521) passes through the municipality and links Molemole to Botswana to the west.

The following district growth points have been identified in the Capricorn Municipality's SDF, namely Mogwadi and Morebeng. The following municipal growth points, Mohodi and Ramokgopa were identified in Molemole municipality's SDF.

Molemole Municipality comprise of 37 settlements which are located within 13 wards. Molemole is predominantly rural and has two towns, namely, Mogwadi and Morebeng

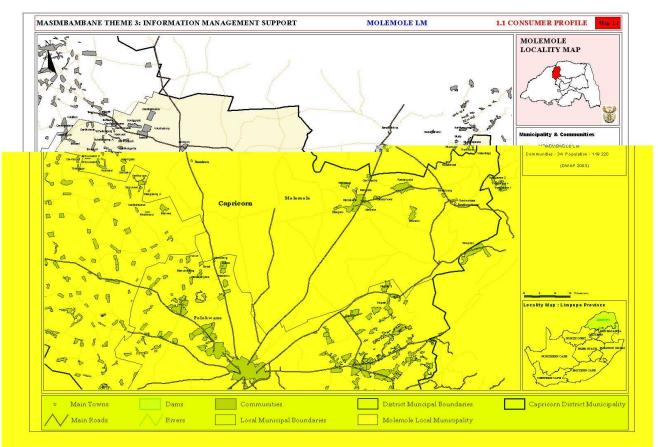


Figure 1: A map showing locality of Molemole Municipality within Limpopo Province

Source: CDM GIS Unit

# 2. DEMOGRAPHIC PROFILE

# 2.1 Population density

According to Census Information (2001) of Statistics South Africa, Molemole Municipality has a total population of 109,445 persons, with an average household size of 3,9 and a total of 28 923 households.

However the 2007 Stats SA Community survey show a total population for Molemole to be 100 404. A total of 27 889 households' lives in Molemole and the average households size is 6 persons.

Molemole			
Municipality	Population	No. of Households	Average Household Size
2001	109 445	28 923	4
2007	100 404	27 889	6

Source: Stats SA Census 2001& Stats SA Community Survey 2007

der review.

The municipality will use both Census Information 2001 and Stats SA Community Survey 2007 for planning purposes and to reflect the backlogs.

## 2.2 Age and gender distribution

Table 2 indicates that the majority of the population in Molemole Municipality is in the age group of 0 - 19years, which is made up of 52 486 children. Almost 50 percent of Molemole's population falls into this category, the statistic indicates a relatively high future population.. It is important to note that the majority in the age group are Female (27 659), compared to Male's (24 8827). The age group 20 - 39 comprise of 24 229 people. The next age category 40 - 59 is made up by a mere 13 992 individuals. The last age category 60 - 85+ is made up of fewer people (9 670). The prospects of a growing population have implications for planning such as, provision of social, and health and welfare infrastructure.

The table 2 below shows a Male: Female ratio that is normal. Females are in the majority in most of the age groups. The male: female ratio indicates a high male absenteeism which suggests that a significant number of males in Molemole Municipality are working in other provinces, such as Gauteng, to earn an income and come home periodically.

Age Group	Male	Female	Total	
0-4	5 880	6 779	12 659	
5-9	6 001	7 177	13 178	
10-14	7 134	6 604	13 738	
15-19	5 812	7 099	12 911	
20-24	3 338	4 364	7 702	
25-29	2 774	3 215	5 989	
30-34	2 928	3 303	6 231	
35-39	1 570	2 737	4 307	
40-44	1 794	3 362	5 153	
45-49	1 436	2 036	3 499	
50-54	1 272	1 717	2 989	
55-59	981	1 394	2 375	
60-64	1 128	1 340	2 468	
65-69	762	1 615	2 377	
70-74	493	1 074	1 567	
75-79	323	1 056	1 379	
80-84	308	399	707	
85+	451	721	1 172	

Table 2: Age Distribution by Gender

Source: Community survey, 2007, (Stats SA)

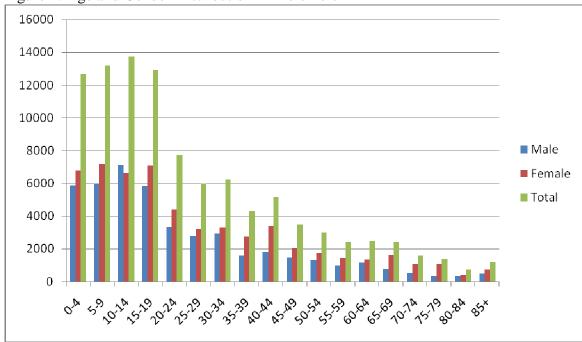


Figure 2: Age and Gender Distribution in Molemole

Source: Stats SA, Community Survey, 2007,

# 2.3 Population per Race

The overwhelming majority of the population, that is, 99 765, is made of Black African born in South Africa, (Community survey, 2007, Stats SA). The statistics depicted by table 3 show a decline in population densities for various groups, culminating in a decrease in the overall population.

Table 3: Population densities for various racial groups

RACE	2001	2007
Black	107 618	99 765
Coloured	30	-
Indians or Asians	93	-
Whites	1 704	693
TOTAL	10 9 445	100 4

Source: Community survey 2007, (Stats SA)

# 2.4 Dependency ratio

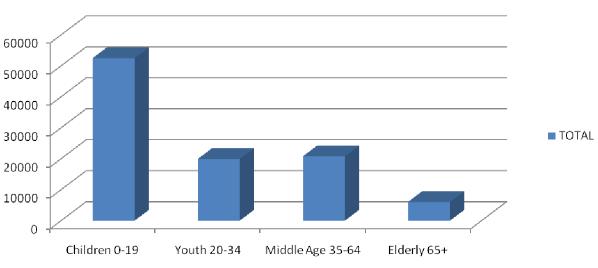
Table 4 indicates that 53% of Molemole's population is under the age of 20 and 6% comprised of the elderly. The statistics indicates that majority of the population; about 59% is dependent on the income of others The implication for planning is that child support grants, housing scheme for orphaned children and other social and welfare infrastructure be expanded to include this growing age group.

AGE	NUMBER	ERCENTAGE
Children 0-19	52 486	53%
Youth 20-34	19 922	20%
Middle Age 35-64	20 774	21%
Elderly 65+	6 030	6%
TOTAL	100 404	100%

Table 4: Dependency ratio in Molemole Municipality

Source: Community Survey 2007, (Stats SA)

### Figure 3.



# **Dependency Ratio for Molemole municipality**

Chart A 2: Dependency Ratio for Molemole municipality

## 2.5 Level of education

About 15, 6% of the population in the municipal area has no formal education at all, (Community survey, 2007, Stats SA). Majority of the population, about 67, 8%, has a limited education of less than Grade 12, (See table 5). These people thus face restrictions in terms of income levels and upward mobility. In most cases they are unable to afford required training likely to give them access to better work opportunities. The municipality need to intensify the back to school campaign and other campaigns aimed at improving the level of education. The municipality may consider establishing FET Colleges as an option for increasing opportunities for a number of school leavers with an education of less than grade 12. The trend if left unchecked could breed future indigent's, criminals and dependency syndrome.

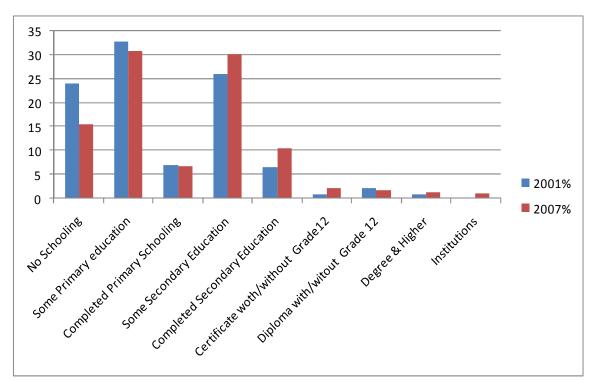
The consistent sterling performance over the years of schools within Molemole, in particular Dendron High School is recognized and appreciated by the municipality. The good results serve as an inspiration for the Municipality in its endeavour to establish an FET college.

|--|

Category	2001	Percentage	2007	Percentage
No Schooling	23 293	24.0	13 650	15.6
Some Primary Education	31 941	32.8	27 084	30.9
Completed Primary School	6 799	7.0	5 836	6.7
Some Secondary Education	25 288	26.0	26 531	30.2
Completed Secondary Education	6 373	6.6	9 094	10.4
Certificate with/without Grade 12	818	0.8	1 849	2.1
Diploma with/without Grade 12	2 005	2.1	1 562	1.8
Degree & Higher	732	0.8	1 241	1.4
Institutions		0.0	904	1.0

Source: Census 2001 and Community Survey 2007, (Stats SA)

### Figure 4: Level of education



## 2.6 Income distribution

According to Community Survey, 2007, Stats SA, about 49% of the population in the municipality has no income. These poor people live in appalling, dire and hopeless conditions. It is evident from the data that 23, 3% of the population earn less than R800 per month, whereas about 16% take home less than R1600 per month. Majority of the population, about 75%, survives on a monthly income of less than R1300 per month.

The statistics show a significant increase in the number of people living below the breadline. The situation depicted by the statistics indicates a high rate of indigents within the municipal boundaries. The municipality has to provide free basic services to a large number of the population.

The picture painted by the statistics arises from the low levels of education, employment and current global financial turmoil. The municipality may opt to encourage community initiative in food production.

Income Category	2001	2007	
No Income	35 245	26 691	
R1 - R400	11 245	4 690	
R401 - R800	7 203	8 958	
R801 – R1 600	2 111	8 599	
R1 601 – R3 200	1 655	1 129	
R3 201 – R6 400	1 412	1 739	
R6 401 - R12 800	379	1 443	
R12 801 -R25 600	60	60	
R25 601 - R51 200	39	-	
R51201 - R102 400	12	-	
R102 401 - R204 800	6	-	
R204 801 or more	6	-	
Response not given	-	194	
Instructions	-	401	
Total	60 047	53 904	

Table 6: Monthly Income Distribution

Source: Census 2001 and Community Survey 2007, (Stats SA)

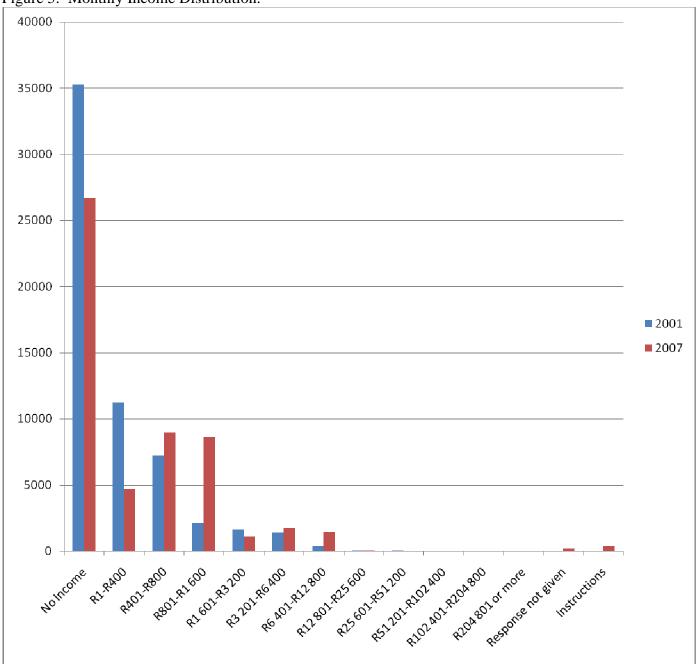


Figure 5: Monthly Income Distribution.

## 2.7 Employment status

Table 7 indicates the employment statistic for Molemole Municipality. Unemployment in Molemole is very high. About 69% of the economically active population is unemployed. The high unemployment can be associated to low educational levels. The high levels of unemployment suggest that the municipality should make provision for high number of indigent and free basic services.

### Table 7: Employment Status

Employment Status	2007
Employed	17 851
Unemployed	8 561
Not Economically active	26 185
Not applicable	1 303
Total	53 00

Source: Community Survey 2007, (Stats SA)

## 2.8 People with disabilities

Table 8 indicates the number of people living with disabilities. The majority of disabilities relates to physically disabilities. The municipality needs to

encourage various service providers to make their services user friendly and accessible to people living with disabilities.

Table 8: People with Disabilities in Molemole

Type of Disability	2001	2007	
Sight	1 295	763	
Hearing	737	156	
Communication	232	16	
Physical	892	2 207	
Intellectual	547	88	
Emotional	597	791	
Multiple disabilities	795	192	
No disabilities	104 347	95 292	
Institutions		899	

Source: Census 2001 and Community survey 2007 (Stats SA)

## 2.9 Access to social grants

Table 9 indicate the different types of social grants that people in Molemole Municipality receive. About 35% of the population in Molemole (34 822) have access to different types of social grants. The highest number of beneficiaries (23 885) are those receiving child support grant. Majority of the population are dependent on grants and are unemployed. The statistics suggest that the municipality should make provision for free basic services to a growing number of indigent.

	± •
Grant Type	2007
Old age pension	8 266
Disability grant	1 829
Child support grant	23 865
Care dependency grant	667
Foster care grant	-
Grant in aid	146
Social relief	-
Multiple social grants	49
Not applicable	64 683
Institutions	907
Total	100 412

 Table 9: Social assistance per grant type in Molemole Municipality

Source: Community Survey 2007, (Stats SA)

## 2.10 HIV/ AIDS Prevalence

HIV/ AIDS prevalence is high in the municipal area. According to (Department of Health, South Africa, 2005), HIV prevalence in Limpopo Province is estimated at 19, 3% while it is estimated at 20% in the Capricorn District. HIV/ AIDS is one of the major causes of high mortality in the municipality, escalating child headed families and poverty. The municipality initiated a move to establish HIV/AIDS forum, which is to be Championed by the Mayor.

Botlokwa Hospital has introduced a few initiatives to help curb and mitigate the HIV epidemic, namely, ARV clinics, Nevarapin, Home- based care, DOTS and mobile teams.

# **3 SOCIAL ANALYSES**

# 3.1 Health facilities

There is one hospital, six clinics and two mobile teams in the municipal area. A need exist to build one additional hospital and five clinics in order for the municipality to meet the health accessibility requirement's. (The backlog is therefore 1hospital and 5 clinics.)

Government	Special	Private	Clinics	Mobile	Mobile	Health
Hospitals	Hospitals	Hospitals		Teams	Points	Centers
1	-	-	6	2	22	1

Source: Department of Health Report, 2006

## 3.2 Educational Facilities

There are 51 primary schools, 30 secondary schools and no FET College within the Municipal area. The backlog in terms of educational facilities is 1 FET College Table 11 shows the educational facilities in Molemole municipality the need for the municipality to establish FET College to assist the growing number of learners who fail grade 12 cannot be overemphasized. The teacher/pupil ratio in schools in the municipal area compares very favorably to the national norm used by the Department of Education, that is, 1: 40 for primary schools and 1: 35 for secondary schools.

Table 11: Educational Facilities in Molemole municipality

Primary	Schools	Secondary Schools	Total
51		30	81
		I 1 0007	

Source: Molemole Socio- Economic Impact study, 2007.

## 3.3 Safety and Security

There are 3 police stations and 1 satellite police station, 2 magistrate offices and 1 high court in Molemole municipality. There is a need to build 2 additional police stations in order to serve the bought farming areas and the commercial farming areas. The backlog as far as Safety and Security is concerned is 2 police stations Table 12 show a general decline in the levels of crime in the municipal area. Contact crimes, such as, murder, sexual crimes and common assault are declining. A number of Community Policing Forums ( CPF) were launched in various villages

Crime Category	March 2007	March 2008	March 2009
CONTACT CRIME (CRIME AGAI	NST THE PERSON	)	ŀ
Murder	5	7	3
Total sexual crimes	39	50	38
Attempted murder	7	8	6
Assault with GBD	105	97	113
Common assault	50	52	47
Robbery with Aggravate	37	25	29
Common robbery	27	23	13
CONTACT – RELATED CRIME			
Arson	2	4	2
Malicious dam to proper	60	48	58
PROPERTY – RELATED CRIME			
Burglary business prems	35	36	63
Burglary residential pre	114	146	127
Theft of motor vehicles & motor cycle	7	5	5
Theft out of motor veh	16	10	15
Stock - theft	6	15	10
CRIME HEAVILY DEPENDENT O	N POLICE ACTIO	N FOR DETECTION	DN
Illegal possession firearm and ammunition	5	0	2
Drug – related crime	49	47	16
Driving under influence of alcohol or drugs	1	7	11
OTHER SERIOUS CRIMES			·
All theft not mentioned elsewhere	102	108	120
Commercial crime	7	8	27
Shoplifting	5	12	32
SUBCATEGORIES OF AGGRAVATED RO	<b>OBBERY FORMIN</b>	G PART AGGRAT	ED ROBBER
Carjacking	0	1	0
Truck hijacking	0	0	0
Robbery at business pre	1	2	5
Robbery residential pre	1	5	12

### Table12. Crime types in Molemole municipality

Source: Crime Information Management- South African Police Service

## 3.4 Special focus

The special focus section ensures that all special groupings in the municipality are mainstreamed into the development agenda. The Special focus section encompasses issues of youth, elderly, women, disability

and HIV/AIDS. In making sure that we respond to the needs of those groupings, various special focus IGR structures have been launched, supported and consulted.

# **4 ECONOMIC ANALYSIS**

With the advent of democracy, the function of local government has expanded to include social and economic development of communities, sustainable service delivery and the promotion of a safe and healthy environment. By virtue of being close to the people, municipalities are expected to play a leading role in the country's struggle against povertv and underdevelopment. Municipalities derive the developmental mandate from the Constitution of South Africa, 1996.

Molemole municipality is predominantly rural and characterised by high levels of poverty and inequalities A large part of Molemole's economy depends on agricultural development. The municipality produces the finest potatoes and tomatoes for the export markets. However the agricultural sector has contracted significantly, resulting in many crop commercial farmers opting for game farming. Those employed are predominantly employed in government and community service sectors, followed by those working for a household, then retail and trade, followed by construction and then agriculture. Majority of households derive their income from social grants, public sector and informal sector.

Molemole municipality is the second largest economy, after Polokwane municipality, in the Capricorn District municipality.

The lack of an LED strategy and Housing Chapter are a serious challenge facing the municipality. However, plans are already in place to solicit assistance from the Department of Local Government and Housing with the development of the LED strategy and the Housing Chapter. The existence of the LED forum is an advantage to the municipality.

## 4.1 Macro Economic Indicators

Macro -economic indicators show the structure of the economy of Molemole municipality and the size of its economic sectors and trends in relative sizes over time. Molemole municipality contributes 15.8% of Capricorn District Municipality's Gross Domestic Product (GDP), making the municipality the second largest economy in CDM. Table 13 show that agriculture is the biggest contributor to Molemole's GDP with 31.5%, second is transport/ communication (26.9%) and third is finance (23.4%)

Table 13: GDP Contribution from Molemole municipality

Sector	Aganang (%)	Blouberg %	Lepelle/Nkumbi	Molemole	Polokwane
Agriculture	3.1	21.6	7.4	31.5	36.4
Mining	4.2	3	27.5	11.3	54
Manufacturing	11.3	3.3	14.5	12.7	58.2
Electricity/Water	1.7	2.7	12.7	19.4	63.5
Construction	5.5	5.4	17.7	15.3	56.1
Trade	3.8	3.6	13.7	16.6	62.3
Transport/Communication	2.8	1.5	2.7	26.9	66
Finance	8	5	3.6	23.4	60
Community	16.2	8	23.7	23.7	38.6
Total	8	5	13.6	15.8	54.5

Source: Statistics South Africa – July 2003

Agriculture is the largest sector is still the largest though showing a decline. Approximately 80% of agricultural land is utilized for subsistence and commercial farming. Agriculture employs 6.83% of the total labour force, followed by social & community service with 2.56% and then private households at 1.61%, see table 14. The average annual income in

Molemole is very low. The minimum subsistence income for households to survive in Limpopo is considered to be R1 300 per month. Nearly half (46%) of the households receive less than R1 100 per month. The low household's income is a key constraint in planning for infrastructure delivery in terms of affordability.

 Table 14: Employment per Sector for Molemole municipality

Sector	Number	Percentage
Agriculture	7476	6.83
Mining	72	0.07
Manufacturing	328	0.30
Electricity ,Gas& Water supply	105	0.10
Construction	682	0.62
Wholesale & Retail Trade	1618	1.48
Transport & Communications	503	0.46
Financial & Business	466	0.43
Community & Social services	2801	2.56
Other	-	0.00
Private Households	1759	1.61
Undetermined	705	0.64
N/A	92927	84.9
Total	109 441	100

Source: Statistics South Africa – July 2003

## 4.2 Molemole municipality's Economic Development Opportunities

The Municipality has a high potential in agricultural development. A massive production of various farming products, mainly potatoes, tomatoes, Cassava, Jatropha and game, has a huge potential for agro - processing industries. According to CDM"s LED strategy, 2002, potatoes are by far the most important crop in CDM with a production value for the year 2000 exceeding R200 million. This is followed by tomatoes (R98 million), eggs ( R88 million) and broilers and beef almost equal at R61 million. The high and finest production of potatoes and tomatoes should encourage the municipality to establish processing plants and markets. The import parity pricing has increased the maize price to such an extent that an opportunity is created for potatoes to become an alternative source of basic nutrition. This would result in a considerable increase in the markets for potatoes in their raw form and as a substitute for maize in various food preparations. Opportunities can be created through establishing plantations of oil producing jatropha. Jatropha is ideal for idle agricultural land, producing more than 1.6 million litres of diesel from 1 000 hectares of land. There is also a potential for forestry development at Morebeng.

Retail or commercial opportunities exist in the form of three economic activity nodes located at Mogwadi, Morebeng and N1 (along Machaka corridor). These activity nodes provide for convenience shopping and can be classified as 2<sup>nd</sup> order retail activities with a potential for industrial development.

The existence of the north – south transportation corridors and the railway line provides the municipality with the opportunity to be integrated into the logistic hub identified in the Provincial Growth and Development Strategy. The north – south transportation corridor is made up of : a. the N1 (along Machaka corridor) that link Molemole municipality to Zimbabwe (Trans – Limpopo), via Musina, b. The R36 road that link Molemole to Mopani District Municipality (Maputo corridor). c. The R521 which link Molemole to Botswana, via Alldays

A large variety of minerals occur in the municipality area, although most of them are small in size, uneconomical or suitable for exploitation by small – scale miners. These include iron, gold, copper, graphite, nickel, lithium, chromite, corundum, and resources of stone dimension stones. Currently there are several dimension stone quarries operating in the municipal area. These quarries have a potential to grow into larger

### 4.3 Tourism

Molemole municipal area is richly endowed with natural assets and unique natural attributes. Molemole municipality is currently a domestic and international tourism destination. The municipality is a gateway to Zimbabwe and Botswana. A number of tourist attractions and resources already exist in Molemole municipality which include the Tropic of Capricorn needle, Motumo Trading Post, Machaka game reserve, privately owned game farms and Morebeng settlement (formerly known as Soekmekaar) which has a historical significance.

#### \*CHALLENGES:

# **5 SPATIAL ANALYSIS**

The purpose of the Molemole Spatial Development Framework (SDF) is firstly to assess the position of the Local Municipality from a District, Provincial and National perspective and secondly to serve as a guide for Molemole Municipality in order to ensure that the Spatial Development Framework of Molemole links to the overall perspective of the District. The objective is to ensure that Molemole's SDF contributes towards the orderly spatial structure of the District and the Limpopo Province.

The Spatial Development Framework is developed as a legal requirement in terms of the Local Government. Municipal System Act, 2000. Molemole's SDF can be projects if proper planning and marketing of the products is put in place. These quarries only produce rough blocks. If these blocks are processed into finished products the revenue and jobs created will possibly increase.

The dynamic people and their rich culture are an asset for the Municipality. The culture and heritage of Molemole can be exploited, packaged, exposed and sold to both the domestic and international tourist.

The lack of an LED strategy, Tourism strategy and Housing chapter is a serious handicap for the advancement of Molemole municipality's local economic development. Lack of reliable water sources impact negatively on agriculture and threatens food security therefore resulting in farmers converting from crop farming to game farming.

### **INTERVENTIONS**

The municipality has formed a partnership with the Department of Local Government and Housing to develop the LED strategy, Tourism strategy and Housing Chapter.Ineraction with Dwaf, Agriculture and Farmers regarding alternative water sources for commercial agricultural purposes.

viewed as a spatial representation of the compiled IDP. Therefore the SDF forms part of the IDP process and should be included as one of the sector plans. The aim of the SDF is to facilitate strategic, indicative and flexible forward planning system in order to guide planning and decisions on land development.

The challenge facing the municipality is that the biggest chunk of the land is in the hands of traditional leaders. Traditional leaders continue to allocate land without prior consultation with the municipality. The other challenge is that land earmarked for development is allocated without first putting services in place.

## 5.1 Location

Molemole Municipality is located on the north eastern side of Capricorn District. The N1 crosses through the Municipal area linking Molemole to Zimbabwe to the north. The municipality spatial characteristics by comprise of the following: farms, small scale mining, housing (low cost, informal, middle income)

## 5.2 Land Uses

### 5.2.1 Residential Development

The residential/ settlement areas are primarily structured around the urban development nodes of Botlokwa, Morebeng and Mogwadi. In addressing existing and future residential development, the focus should be on the following principles:

- The settlement areas should focus on service and infrastructure development. If the residential areas are separated from each other, the serviceability cost becomes too expensive
- The settlement areas should be delineated by an urban fringe, as to contain future uncontrolled settlement growth. This principle will contain urban sprawl and promote residential intensification.
- The development of the core settlement areas should be linked to sustainable areas in terms of population. By establishing integrated larger settlement concentrations, complementary higher order social, economic and recreational facilities will be established.

Within Molemole municipal area the settlement concentrations should be structured as follows:

• The Botlokwa area is the primary urban settlement area adjacent to the N1 (along

## 5.2.2 Agricultural Development Zone

Within Molemole Municipality, the big chunk of land is classified as agriculture. This sector is unique in as far as it has sufficient adaptability to compliment other sectors. transportation networks (road and rail), agricultural areas (commercial and subsistence) recreational and community facilities.

Machaka corridor). Smaller settlement areas should be integrated with larger areas to become an integrated urban environment.

- In view of its strategic locality along major transportation routes, and the railway line in case of Morebeng, it is proposed that the urban areas of Mogwadi and Morebeng. It is proposed that the urban areas of Mogwadi and Morebeng become 2<sup>nd</sup> order settlement nodes. The aforementioned areas are also centrally located in terms of dominant agricultural practices.
- Although the settlement areas of Mokomene and Mohodi is not strategically located along major transportation routes, these areas provide strategic support (employment, social services and linkages) to the areas of Botlokwa and Morebeng (Mokomene) and Mogwadi (Mohodi).
- The other smaller settlement areas, particularly in the western part of Molemole municipal area is fragmented

In view of the challenges and the diverse nature of agricultural activities, not only in terms of extent, but also the use, agricultural development opportunities are categorized into three, namely, intensive zone, extensive farming and urban agriculture.

### 5.2.3 Commercial / Industrial development

The commercial and industrial activities are primarily characterized by very limited higher order facilities in the municipality as most of the residents conduct shopping in bigger centers. The pricing structure of goods is higher than in the major urban areas.

## 5.3 Hierarchy of settlement in Molemole municipality

The basic element of a spatial pattern comprise nodes and networks in an area, which in turn are made up of micro land – uses, such as settlement, agricultural areas, mining areas, conservation areas and communication or transport networks. Growth points (first order) are towns and villages or a group of villages located relatively close to each other where some form of economic, social and institutional activities, and in most instances a substantial number of people are grouped together. These growth points seem to have a natural growth potential but some do not develop to their optimum potential due to the fact that capital investment are made on an ad hoc basis without any long – term strategy for growth points and as a whole.

The three categories of growth points are described in terms of relative importance:

- Provincial growth point (pgp): A provincial growth point is the highest order in the hierarchy and therefore also the most important type of growth point. All the PGP's have a sizable economic sector providing jobs to many local residents. They have a regional and some a provincial service delivery function, and usually also a large number of social facilities (e.g. hospitals, tertiary educational institutions)
- District Growth Point (DGP): These growth points already have a meaningful economic sector with some jobs creation, various higher order social facilities such as hospitals and health centers. Most DGP's have a large number of people grouped together. DGP's include settlements such as Mogwadi, Morebeng and Mphakane Points (MGP): In terms of the various categories of growth points

the MGP's have a relatively small economic sector compared to the DGP. MGP's serve mainly farming areas often have a sizable business sector providing a meaningful number of job opportunities. MGP's include settlements such as Mokomene, Mohodi and Eisleben.

The following hierarchy of settlements were identified in Molemole municipality's SDF:-

The first order settlements are made up of towns and villages or a group of villages located close to each other, namely, Mphakane(along Machaka corridor), Mogwadi and Morebeng.

Second order settlements are individual settlements located close to each other which have a small or virtually no economic base, meaningful social and often some institutional activities, but a substantial number of people of people located at these settlements. In most cases the population concentration points form part of a settlement cluster, which has one or more growth points within a cluster, for example, Mokomene, Mohodi and Eisleben..

Third order settlements exhibit some development potential based on population growth and service function potential, although most of them only have a very limited or no economic base. Most of these settlements have 5000 people or more, and do not form part of any settlement cluster. Most of these settlements are relatively isolated in terms of surrounding settlement, namely, **Ga-Phasa, Brussels, Ga-Moleel.** 

## 5.4 Strategic Development Areas (SDA's)as per Municipal SDF

Spatial planning is supposed to provide strategic direction to municipalities in terms of location of public investment, particularly capital expenditure. Investment decisions should support the hierarchy of settlements and seek to normalize the existing spatial patterns. The SDA's should be actively supported and promoted in terms of provision of bulk infrastructure, active

marketing of the areas, provision of incentives for developers and compilation of land – use plans.

### Molemole has identified the following SDA's:

- Machaka Corridor along the N1
- Mokomene
- Mohodi
- Eisleben
- Mogwadi
- Morebeng

Over and above the identified strategic development areas, there is a portion of land identified and earmarked for industrial development,middle and upper housing and shopping complex in Machaka (along Machaka corridor) and Ramokgopha. This is in

# 5.5 Land Reform

A fairly large part of Molemole municipality has been subjected to land claims. About 833 km<sup>2</sup> of land 15 under claim, constituting 24, 88% of the municipal area. A total of 128 claims were received and only 29 claims have been finalised, see table19. The 29

Table 15: Land claims in Molemole Municipality

addition to the land earmarked for Mogwadi shopping complex, garage and housing development ..

### Challenges

A big chunk of land is in the hands of traditional authorities, who continue to demarcate land without prior involvement of the municipality. Another challenge relates to the lack of municipal land for development projects and expansion.

### Interventions

The municipality should strengthen the partnership it is having with Magosi, in order to fast track the release of land for development.

restituted land claims projects include the following: Leswika co-operatives, Bagobadi, Bare ga ke leme, Ke lema mmabafana, Lephale le Bašomi, Bašomi Trust, Go tlo metša, Letswa tshemong and Letjepe mpolaye.

			Land claims		
Number of settlements	Area of municipality	Number	Percentage	Area claimed	% of municipal area claimed
37	3,347km²	128	18,29	833km²	24,88

Source: Capricorn IDP 2003/2004

Molemole has in total: 42 land reform projects, covering in total 31800 hectares and officially 6152 beneficiaries. Molemole has the following land reform projects:

- 6 restitution projects, concerning in total 16901 hectares and officially 3791 beneficiaries;
- 17 SLAG projects, concerning 8747 hectares and officially 1183 beneficiaries;
- 17 LRAD projects, concerning 4027 hectares and 178 beneficiaries (source: Department of Agriculture, 2005)

LAND REFOR	M IN MOLEMOI	LE PER 1	<b>TYPE O</b>	F LAND REFORM PR	OJECT		
Type of land reform project	Project	Legal entity	Title deed	Origin	Transfer date	Households	Area (ha)
Ga-							
Mabohlajene		CPA	Ν	Koninggratz/Dendron	04.10.2004	936	52
(urban)	Makotopong	СРА	Y	Makopong/Pietersbur g	26.02.2002	950	3600
	Marobla-o- itose	Сра	Y	Moletji/Dendron/Nels pruit	16.01.2004	427	7148
	Morebene	Сра	Ν	Soekmekaar/Matoks	01.07.2005	590	2573
Total restitution						3477	16953
SLAG	Fanang Diatla Trust	Trust	Y	Soekmekaar	09.02.2000	49	62
	Hivyyerilwile trust	Trust	Y	Sekgopo	04.07.2000	30	669
	Ikageng	Trust	Y	Dikgale	16.11.1998	104	418
	Kgadima	Trust	Y	Sekgopo	05.10.2000	88	1140
	Lehlabile trust	Trust	Y	Soekmekaar	01.02.2000	43	720
	Lehlareng	Trust	Y	Sekgopo	17.11.2000	52	1139
	Mapiribiri	Trust	Y	Dikgale	26.05.1999	68	289
	Makgato	Trust	Y	Makgato	28.01.2000	55	186
	Makhamotse	Trust	Y	Sekgopo	09.11.2000	121	1392
	Marginalised	Trust	Y	Dikgale	25.06.1998	137	973
	Marobala chicken	Trust	Y	Dikgale	06.06.1999	88	232
SLAG	Matau investment turst	Trust	Y	Makgato	28.08.2000	60	524
	Matshehla	Trust	Y	Dikgale	26.05.1999	60	396
	Soka leholo	Trust	Y	Makgato	28.01.2000	35	104
	Thusanang trust	Trust	Y	Ramokgopa	25.05.1999	45	85
	Waterval	Trust	Y	Dikgale	01.10.2000	59	324
Total SLAG						1094	8653

 Table 16: Land Reform in Molemole per type of land reform project

Type of land reform project	Project	Legal entity	Title deed	Origin	Transfer date	Households	Area (ha)
LRAD	Fishof kgomokgerepi	CC	Y	Blouberg	01.01.2002	4	825
	Tau-tlou-phuti project	CC	Y	Ga-Poopedi	01.01.2005	2	259
	Babogadi trust	Trust	Y	Ga-Poopedi	01.02.2005	6	9
	Gotlotlometsa TR	Trust	Y	Ga-Poopedi	01.02.2005	6	9
	Letswa Tshemong	Trust	Y	Ga-Poopedi	01.02.2005	16	28
	Letjepe Mpolaye	Trust	Y	Ga-Poopedi	01.02.2005	17	26
	Bare gakeleme trust	Trust	Y	Ga-Poopedi	01.02.2005	6	9
	Keya lema trust	Trust	Y	Ga-Poopedi	01.02.2005	6	9
	Ke lema kelenoshi	Trust	Y	Ga-Poopedi	01.02.2005	6	9
	Mokgadi trust	Trust	Y	Ga-Poopedi	01.02.2005	6	9
	Letlapa go lema TR	Trust	Y	Ga-Poopedi	01.02.2005	6	9
	Mmabafaata Trust	Trust	Y	Ga-Poopedi	01.02.2005	6	9
	Lephala le basomi	Trust	Y	Ga-Poopedi	01.02.2005	6	9
	Basomi trust	Trust	Y	Ga-Poopedi	01.02.2005	6	9
Total LRAD						120	3117
TOTAL						4691	2887

N.B. out of the 42, 3 projects- Re ya Lema, Makgato, Up North/Central could not be assessed due to different reasons. (Source: University of Pretoria, 2005)

### **Challenges**

3 land reform projects are relatively a success. It concern 1 restitution farm, 1 SLAG farm and 1 LRAD farm. This is due because of the following reason:

- Most of the beneficiaries lacked farming skills.
- Mismanagement and misuse of funds
- Lack of collective action and institutional isolation.
- Lack of conflict resolution system and mediation.

### **Interventions**

- Training of beneficiaries.
- The need for adapted integrated institutional structures, including control and monitoring systems.
- Enhancing collective action.
- Linking land reform to sustainable development.

## 5.6 Housing

Table 17 indicates the various housing arrangements inMolemole.According to census 2001, 25 689

households reside in formal Housing. However, the 2007 community survey indicate that 23 416

households are housed in formal dwellings. The statistics show an increase in the number of household living in informal dwellings/shack, despite a decrease in the total number of households.

The reason for change in situation regarding people having access to decent housing can be attributed to high unemployment levels, low income levels and the impact of HIV/AIDS. On the basis of the statistics, the municipality should prioritize housing and develop a plan to eradicate informal housing. Definition of formal housing is an area that requires further research or collaboration between Stats SA and Molemole Municipality.

Types of housing arrangements	2001	2007
Formal	25 689	23 416
Traditional dwelling	986	99
Informal	1 092	444
Other	1 159	3 333
Total	28 926	27 296

Census 2001 and community Survey 2007, stats SA

# 6 ENGINEERING INFRASTRUCTURE ANALYSIS

## 6.1 Water

Molemole municipality is a water service provider on behalf of CDM. Aservice level agreement between the water service authority(CDM) and water service provider(Molemole) was signed.Table 18 show a decline in the number of households accessing water in Molemole Municipality. The number of households accessing water decreased from 23 007 in 2001 (Census Stats SA) to 21 722 in 2007 (Community Survey, Stats SA). The backlog in terms of this service is 5574 households, who access water from rivers, spring and vendors.

The drop in the provision of water services can be as a result of the lack of reliable water sources and drought (which affect the water table). Molemole relies entirely on groundwater for its water supply for primary and agricultural use. Majority of households in Molemole use pit toilets which have a potential of polluting ground water and thereby rendering it unsafe for domestic consumption. The high levels of unemployment and indigents make it difficult for the municipality to introduce cost recovery measures in the villages. According Statistics South Africa (Non-Financial Census, 2008) 19 595 households receive Free Basic Water.

The fact that some households rely on water vendors and other forms of water supply which may not be healthy and expensive is a worrying factor. The exorbitant amounts water vendors charge have a negative financial consequences for the already impoverished residents. The Municipality may consider procuring additional water tankers. Poor management of water supply services is experienced resulting in high losses and high water use. The present water use exceeds the supply due to excessive losses, informal connection, wastage and high consumption.

Challenges:

The municipality is water scarce and relies entirely on underground water. The ground water availability depends on rainfall and varies from season to season .The huge financial resources required to transfer bulk water from Nandoni dam to Botlokwa and from Glen Alpine dam to the western part of the municipality is a challenge. Interventions:

The municipality in partnership with CDM, Dwaf Lepelle- Northern water and private sector should secure funding for bulk water supply.

Type of water by source	2001	2007
Piped water	21 563	17 321
Borehole	1 444	4 401
Spring	30	-
Dam/Pool	137	99
Water vendor	4 413	5 301
River/Stream	107	-
Rain water tank	36	-
Other	1 194	174
Total	28 924	27 296

Table 18: Access to water in Molemole	
---------------------------------------	--

Source: Census 2001 and community survey 2007 (Stats SA)

## 6.2 Sanitation

The municipality is a service provider on behalf of Capricorn District Municipality, which is the authority. The statistics as depicted by table 19 show a steady decline in the proportion of households having access to sanitation. The number of households having access to sanitation dropped from 8 196 in 2001 to 5 384 in 2007. About 21 912 households do not have access to the service (backlog) The decline in the proportion of household having access to sanitation prevails despite decrease in the number of households. The increase in the number of households with no access to sanitation poses a serious health risks. The increased number of pit toilets may result in polluted ground water which may cause health and environmental hazards. Overflowing ponds in Mogwadi contaminate ground water and also pose a health risk to both humans and animals. This area has to be declared a go area for both humans and livestock. The municipality may consider establishing a conventional sewer plants. About 23 093 households had access to Free Basic Sanitation, according to Statistics South Africa (Non – Financial Census, 2008).The municipality, given its budget, is not going to be able to meet the millennium target.

#### Challenges:

The huge sanitation backlog will require massive capital injection to clear, which is a challenge for the institution. The lack of natural water resources, a precondition for rolling out waterborne sanitation, is another challenge. The municipality is also threatened by waterborne diseases, such as cholera.

Intervention:

The municipality in partnership with CDM and private sector to raise funds and also apply new, improved technologies to eradicate the backlog.

Types of Sanitation	2001	2007
Flush toilet (connected to sewerage system)	1 946	2 382
Flush toilet (with septic tank)	1 937	2 163
Dry toilet facility	-	54

#### **Table 19: Access to Sanitation**

Pit toilet with ventilation (VIP)	4 313	785	
Pit toilet without ventilation	15 186	20 083	
Chemical toilet	315	-	
Bucket toilet system	153	-	
None	5 073	1 829	

Source: Census 2001 and community survey 2007 (Stats SA)

## 6.3 Energy

Molemole municipality holds electrification license in two towns, namely, Mogwadi and Morebeng. In the villages Eskom is the service authority. The table 20 below shows an improvement in the proportion of household having access to electricity. According to census 2001 about 21 590 household had access to electricity and the number increased to 25 577 household in 2007, (Community survey, Stats SA). The backlog is only 1 739 households Majority of households in Molemole receive free basic electricity. However there are a sizeable number of households who rely on firewood as a source of energy. The massive use of firewood has dire environmental consequence. The use of firewood in Molemole Municipality is an issue which requires further investigation by both Molemole Municipality and Stats SA.

About 6 972 households had access to Free Basic Electricity, according to Statistics South Africa (Non – Financial Census, 2008).

### Challenges:

The establishment or expansion of settlements without prior involvement of the municipality impedes on proper planning and rollout of services.

#### Interventions:

The municipality has to improve its relationship with Magosi in order to enable smooth and timeous provision of services.

Table 20: Access	to	energy
------------------	----	--------

Energy type	2001	2007
Electricity	21 590	25 557
Gas	30	-
Paraffin	715	413
Candles	6 404	1 306
Solar	60	-
Other	125	-
Total	28 924	27 296

Source: census 2001 and community Survey 2007, Stats SA

## 6.4 Refuse Removal

Refuse removal is the competency of the municipality, whereas, waste management is a district function Table 21 indicates the status quo with respect to refuse removal services within Molemole Municipality. The majority of households, about 87% had no access to refuse removal in 2001. The backlog is huge, about 23 071 households do not access to any form of refuse removal services. However the number of households having no access to refuse removal dropped to 85% in 2007 (Community Survey, Stats SA). Most households bury or burn their own refuse or just throw away. At present there are only 2 landfills sites (Mogwadi and Morebeng) which are not licensed. The dumping site in Botlokwa is also not licensed and fenced. Littering and the use of unlicensed dumping sites is a recipe for environmental disaster.

An urgent need exist to establish properly planned, standardized and managed landfills in the municipality.

The declining number of households having access to refuse removal imply that it should be cheaper for the municipality to extend coverage of services to fewer households. According to Statistics South Africa (Non-Financial Census, 2008), 6 972 households had access to Free Basic Refuse Removal.

#### Challenge:

The municipality provides the service in the two towns only, namely, Morebeng and Mogwadi.The other challenge is that there is no single landfill that is licensed.

#### Interventions:

The Capricorn District Municipality has put aside a budget to construct a standard, licensed landfill that will enable Molemole municipality to extend the service to the villages.

## Table 21: Access to refuse removal

Different mechanisms for providing refuse removal	2001	2007
Removed by local authority once a week	2 055	3 860
Removed by local authority less often	183	365
Communal refuse dump	1 430	-
Own refuse dump	23 824	22 675
No rubbish disposal	-	396
Other	-	-
Total	28 925	27 296

Source: census 2001 and community Survey 2007, Stats

## 6.5 Telecommunications

Telkom's public telephone service provides telecommunication to 56.2% of households in Molemole municipality. A small percentage of households (7.12%) do not have access to a telephone.

A substantial percentage of households have access to mobile phones (17%). About 1992 households have telephone inside their dwellings.

### Table 22. Telephone access in Molemole municipality.

Table 22. Telephone access in Molemole municipality.						
Source	Number of Households	Percentages				
Telephone in dwelling& cellphone	895	3.21				
Telephone in dwelling only	1097	3.93				
Cell phone only	4742	17.00				
At a neighbour nearby	1401	5.02				
At a public telephone nearby	15692	56.27				
At another location nearby	1108	3.97				
At another location not nearby	967	3.47				
No access to a telephone	1986	7.12				
Total	27 888	100				

Source: Census 2001

# 7 Public Transport and Roads

## 7.1 Public Transport in Molemole municipality

The majority of people, about 87% make use of public transport, in the form of taxi, bus and train as a area, see table 23, it is therefore important that the public transport system be system be supported by properly maintained road facilities and adequate accessibility to be majority of residents.

The railway line is located within the eastern part of the municipality and serves as a link between Limpopo and Zimbabwe. The town of Morebeng serves as an intermodal transfer area with ease of access to the station, taxi rank and bus terminus. Donkey Carts are an important mode of transport in the municipal area. The municipality should support and create awareness on the use of non motorised transport.

rusie 25. Billelent modes of transport used within the mainerpart area.					
Mode of Transport	No of users	% of users			
People using taxis	1691	2,8%			
People using buses	908	1,5%			
People using cars as passengers	3046	5,1%			
People using cars as drivers	1497	2,5%			
People using train	132	0,2%			
People using foot	52 564	87,2%			
People using bicycle	274	0,5%			
People using motorcycle	187	0,3%			
TOTAL	60 290	100%			

Table 23. Different modes of transport used within the municipal area.

Source: Molemole SDF, 2007

## 7.2 Road Networks

About 90 % of the road networks in Molemole are made up of gravel roads which are poorly maintained. molemole extends up to about 398 km of which only 10 km is tarred. The backlog is about 388km of roads which require tarring. The road networks in the municipality are in a sorry state of affairs.

There are four national roads which converge in Molemole municipality and link the municipality with other local and district municipalities and other provinces. These national roads are maintained by the National Roads Agency (NRA) and include the following:

The N1 (along Machaka corridor) which link Limpopo to Zimbabwe.

R36 from Marite in Mpumalanga boarder up to the intersection with the N1 at Botlokwa (along Machaka corridor.

The R521 which link Mogwadi and Polokwane.

The R81 from Polokwane, via Molemole, to Giyani.

The provincial road network is currently the responsibility of the Roads Agency Limpopo (RAL) and the Limpopo's Department of Public Works. District roads are the responsibility of Capricorn District Municipality. Molemole municipality is responsible for all access roads and internal streets within the municipal area. In view of the large rural component, the majority of the roads within the Municipal area are gravel which makes accessibility to and from certain settlements very difficult, especially during rainy seasons. A number of roads have been identified to be upgraded within the municipality which

## 8 ENVIRONMENTAL ANALYSIS

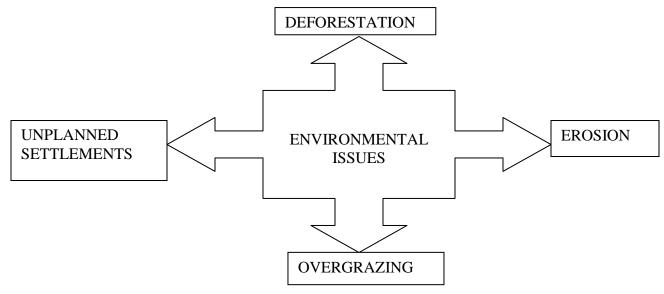
### 8.1 Overview

This section highlights the physical environmental situation within the Molemole jurisdiction. It focuses on the existing major environmental problems and their will improve accessibility between respective settlements which include the following:

- Eisleben/ Ramokgopa road D3142
- Matipane/ Madikana road D 1523
- Makgato/ N1 road
- N1/ Mangata/ Sekakene/ Leeukraal road D3132
- Overdyk/Devonia/Ga- Manthata road D3332
- Morebeng/ N1/ Mogwadi roads
- Maupye Road D 3458
- Kanana / Westphalia road D3459

causes. The following environmental problems have been identified as follows:

Figure 5: Environmental Problems experienced in Molemole Municipality



#### a) Deforestation

According to the statistics South Africa (Census 2001) the total of 13125 (47.06%) within Molemole Municipality are using wood as their source of Energy for cooking. Deforestation takes place throughout the municipality jurisdiction especially in non-urban areas.

This aspect should be addressed by means of awareness campaign to Educate Communities about the importance of protecting environment (trees). Linked to awareness campaign, the District Greening initiatives will try to alleviate deforestation.

#### b) Overgrazing

The major factor in this regard is the overstocking by those practicing farming, especially on communal land in close proximity to settlements. As the land is communally used, no one takes responsibility on the piece of land they used for grazing. The Municipality will engage the Department of Agriculture to help with the problem of overgrazing.

#### c) Unplanned settlements

Only few of the settlements have been demarcated, surveyed and registered at the office of the surveyor general. This has an implication that although the occupants have a right to the land in terms of the Traditional Authority system. The sites are not legally registered in their names. Unplanned settlements have a major negative impact on the environment through the establishment of informal settlements, vegetation species are destroyed. The municipality should develop guidelines which will take into consideration EIA and public participation.

d) Erosion

### 8.2 Climatic Conditions

Molemole municipality falls in the summer rainfall region. The Western part of the municipal area is prone to drought. Winter temperatures rarely fall below 0°C and summer maximum often exceed 35°C in certain parts, winter throughout the municipality is mild and mostly frost – free.

### 8.3 Vegetation

Molemole municipality is dominated by the mixed Bushveld vegetation type forming part of the Savanna Biome. The vegetation found here varies from dense short bushveld to a more open tree Savanna. This vegetation type is found in areas where the rainfall varies between 350 and 650 mm/a and the altitude comprises low relief plans at an altitude range of 700 to 1000 mm/a. The major causes in this regard are unplanned settlement conservation of indigenous plant species priority given the fact that alien species encroaches overgrazing and deforestation of vegetation especially by those who used wood as their source of energy. As a result, there are loss of productive top soil and loose parent material due to the detachment of soil particles and their removal by water run-off. The municipality will partner Department of Agriculture specifically the land care section to remedy the soil erosion problems.

#### e) Ecological Sensitive Areas

There are a number of ecological sensitive areas within the Municipal area, namely: Morebeng Wetland and Catchment Mphakane (Motumo) Wetland

#### (f) Waste Management

In terms of the Waste Management Act the municipality is charged with a responsibility to manage waste in its area of jurisdiction.. The Municipality IWMP has got specific issues of waste which amongst other things include waste management hierarchy, status quo and future plans around waste management. Municipalities are supposed to appoint environmental officers and also budget for environmental functions

The municipality has a low annual rainfall. Rainfall is strongly seasonal, and wet and dry seasons can be identified easily. The wet seasons starts from October to March and contributes 85% of the annual rainfall. The largest portion of the municipality experiences a mean annual rainfall of between 300 and 500mm.

The North and Western part of the Municipality is dominated by mixed bushes (Variation 2 of open sciero caya veld). The eastern part of Molemole comprises of sourish mixed Bushveld. Several plant species have medicinal and food value. The species that are most heavily used include euclea undulate (paragative), sclerocarya birrea (diarrhea, dysentery, fruit) and Peltophorum africanum (colic, stomach disorders and sore eyes). The pods from Aerioloba are excellent fodder for stock and the string wood is used in the construction of houses

There are a few endangered or rare species that enjoy statutory protection under the forest Act, namely, Marula tree( Sclerocaryabirrea) and camel thorn (Acacia erioloba). These trees cannot be damaged or destroyed in terms of the Act. The municipality partner

## 8.4 Fauna

Most of the large mammals found in Molemole municipality are herbivores, that is, either browsers or grazers. None of the animals are considered dangerous. No large carnivores are found in this area. The extent of with the Department of Environmental Affairs to protect the endangered species.

Alien invasive species that have been observed in Molemole municipality include sweet prickly pear (Opuntia focus – india), queen of the night (cereus jamacaru) and seringa melia azedarach) and bluegum. The Municipality will partner the Department of Agriculture in order to eradicate the alien species.

the disturbance in the area immediately surrounding rural villages is not conducive to the survival of fauna, particularly mammalian fauna, due to presence of humans and domestic animal.

## 8.5 Conservation Areas

The municipality has one provincial nature reserve, known as Machaka Game Reserve and a number of privately owned game farms.

### 8.6 Water Resources

Molemole municipality is a water service provider on behalf of Capricorn District Municipality. The Municipality relies entirely on ground water for its water supply for both primary and agricultural use. Groundwater equipping is normally of lesser standard than surface pumping installations. This result in high maintenance costs and borehole equipping is not necessarily in harmony with the characteristics. If groundwater installations had to be compared to surface water pump stations, 50% to 100% standby is needed. It is against this background that Molemole municipality in partnership with CDM, DWAF and Lepelle –

## 8.7 Air Quality

Northern Water are embarking on a massive infrastructure project to transfer water from Nandoni dam to supply the Eastern part of the municipality and from Glen Alpine to the western part.

Poor management of water resources and unsustainable use result in high losses of water. The present water use exceeds the supply due to excessive loss resulting from informal connections, leaks, wastage and high consumption. The Municipality must develop water conservation and demand management strategy as a matter of urgency.

There are no significant air quality issues experienced in Molemole as there is a limited mining activity within the area.

### **Environmental Planning Tools**

The following tools were developed by municipality in order to address environmental issues:

- Spatial Development Framework
- Land use Management system
- Integrated Waste Management Plan

• Integrated Environmental Management Plan

The other environmental tools will be developed in future, such as:

- Environmental Management Framework
- Strategic Environmental Assessment
- State of the environment report

# **9 INSTITUTIONAL ANALYSIS**

## 9.1 Overview

Molemole Local Municipality was established in terms of the Municipal structures Act, 1998 (Act no 117 of 1998). Molemole is a category B Municipality as determined in terms of section 4 of Municipal structures Act. The municipal area of Molemole Municipality was proclaimed in terms of the local government demarcation Act, 1998; per provincial notice no 286 of 2000.

## 9.2 Councillors

The council of Molemole consists of 25 councilors. The council of Molemole Municipality may designate any of the office bearers as full time councilors in terms of section 18 (4) of the municipal structures Act, 1998. At present the following are full time councilors:

- Mayor
- Speaker

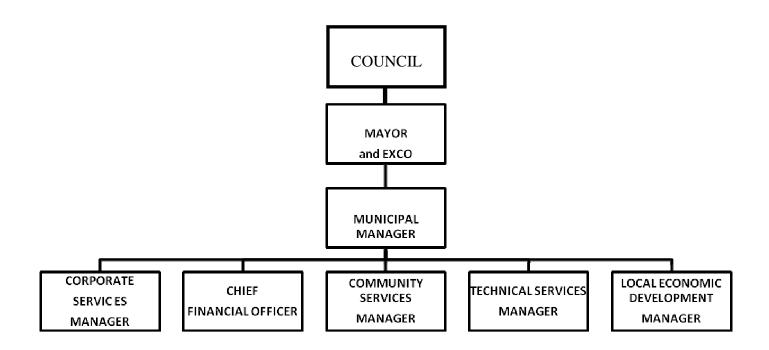
## 9.3 Administrative and organizational structures

The Municipal Manager is the head of the administration and acts as the municipality's Accounting Officer. The administrative structures is divided into five departments headed by section 57 managers reporting directly to the Municipal Manager, namely, Community Services, Corporate Services, Technical Services, Finance and Local Economic Development and Planning (LEDP)

Figure 6: Organisational Structure of Molemole Municipality

• Chief whip

There are 5 traditional leaders and a council of bought farms who sit in Molemole Municipality council, namely Machaka traditional, Makgato traditional, Ramokgopa traditional, Manthata traditional, Mmaleboho traditional and the council of bought farms.



## 9.4 Powers and Functions

The powers and functions of Molemole are as follows:

- Municipal Planning
- Electrical supply in some areas of the municipality.
- Promotion of local tourism
- Building regulations
- Air pollution
- Child care facilities
- Municipal Public Works
- Storm water Management System (build-up area)
- Billboards and the display of advertisement in public places.
- Control of Public nuisance
- Traffic and parking

## 9.5 Public Participation

There is an increased interest in the affairs and programmes of the municipality, ranging from

- Control of undertakings that sell liquor to the public
- Licensing and undertakings that sell food to the public.
- Markets
- Municipal parks and recreation
- Municipal roads
- Noise pollution
- Refuse removal 9.5IGR Forums The following IGR forums exist in Molemole municipality and are used to facilitate dialogue andimplement projects Mayors Forum, Municipal Managers Forum, CFO'S Forum,District Planning Forum,etc.

attendance of council meetings, maximum participation of communities in meetings, wards, project

implementation and reviews municipality's performance.

The Municipality endeavors to involve the community in all its undertakings. The municipality communicates its decisions to the community through both the print and electronic media. The municipality publishes a newsletter on quarterly basis. Communication through the print media is done through newspapers, websites, magazines and newsletters The municipality takes into account the dominant spoken languages, people living disabilities and the illiterate when communicating to the community, stakeholders, affected and interested parties during public meetings, imbizos and meetings with traditional leaders. The ward committees and CDW's (Community Development Workers) play central role in communicating the municipality's development agenda.

## 9.6 Policies and Committees

The Municipality used to have a functional audit committee which meets quarterly. However, since the resignation of the Internal Auditor, the audit Committee has never met. The Municipality must priorities and fill the position of Internal Auditor as a matter of urgency. The institution submits audited financial statements to Treasury. The Auditor General's report for a few years running has awarded the Municipality a disclaimer of opinion. The Municipality has adopted financial policies which will help improve revenue collection, which include, credit control and collection, tariff structure, risk management, asset management, indigent policy and budget. The Municipality intends developing internal capacity to generate financial statements in order to improve the audit opinion when our books are audited.

In terms of Employment Equity the municipality is still grappling with a challenge to ensure that its structures show equitable representation of all groups particularly the previously disadvantaged groups in all business activities. The Employment Equity Plan for Molemole Municipality must be reviewed and aligned to the organizational strategy which seeks to address issues requiring specific focus as informed by the equity principles.

The organization is in a continuous process of ensuring pro-activeness by putting in place preventative and protective measures that will mitigate business risk.

The focus of Molemole municipality's Human Resources Development is to develop the necessary capacity among all stakeholders to enable them to The office of the Speaker develops and adopts an annual public participation schedule which seeks to involve all residents of Molemole municipality.

The office of the Speaker develops and adopts an annual public participation schedule which seeks to involve all residents of Molemole municipality. The ward committees are central to making the office of the Speaker functional and therefore enhance public participation.

Molemole municipality embraced the Batho Pele Principles which are understood to be referring to service delivery. The implementation of Batho Pele Principles will enhance the image of the municipality. Successful marketing of the municipality will futher enhance the possibility of implementing Basic service and LED infrastructure.

discharge their responsibilities towards development of communities. Molemole must ensure that communities throughout the municipality access various training or capacity development interventions. This would be done through conducting institutional capacity assessment, skills audit and performance reviews as well as compilation of Municipal wide skills profile. The attempt by the Municipality to integrate Performance Management principles into the daily implementation of the Integrated Development Plan, as envisaged in the Municipal Systems Act has improved to increase our rate of service delivery. It is however imperative that we evolve a culture of performance with specific reference to accountability of our effectiveness. It is important to note that Performance Management System in Molemole municipality is restricted to Section 57 Managers. The municipality is busy developing a performance management system to cater for the entire organization.

#### Challenges

The lack of key policies such as, Institutional Development plan, Risk management strategy and crime prevention strategy.

#### Interventions

The municipality in partnership with Department of Local Government have already started to develop the Institutional plan.

## 9.7 Financial Viability

A large portion of the municipality mainly comprises of rural villages. Due to the fact that the areas are vastly rural, the municipality's revenue is basically grants dependant. The municipality's budget is financed from equitable shares, conditional grants, property rates, sewerage, and water and electricity revenue. The municipality has adopted the following financial policies, namely, supply chain management, asset management policy, budget policy, credit control and debt collection policy, credit card policy, tarrif policy and investment policy and indigent policy.

The municipality has also signed a service level agreement with the provincial department of roads and transport for collection of licensing fees on behalf of the department. The agency fee resulting from collection is also assisting with the revenue. The establishment of traffic division in the municipality since 2007/2008 has also brought a boost in the own revenue base.

The present challenges faced are that revenue cannot be collected from the villages in terms of MPRA Municipal property Rates Act (MPRA). Negotiation are undergoing with the traditional leaders on the possibility of billing standard rates on property in rural villages, since villages are under the control of the local chiefs.

Venus financial system is being used for billing, capturing and provision of all financial information. The current crisis is that the historically information on the system, for old debtors is not trustworthy. Due to the problems long outstanding debts cannot be fully collected. The debtor's book of the municipality has since increased from R 4 666 141 in 2005/2006 to R 14 759 338 in 2008/2009. This shows a shocking increase of 216% in e debtors for 3 years.

Budget summary	2009/2010	2010/2011
Operational	87 152 119	64 981 177
Capital	14 722 400	22 256 738
Grants revenue	(79 225 000)	(70 526 288)
Own revenue	(22737813)	(16 228 325)
Surplus	(88 924)	(93 669)

#### Management:

Capabilities – the staff component of the departments consists of 15 filled positions out of 22 as per the organogram. Out of seven vacant positions, 2 of them are middle management.

Policies – The municipality has got financial policies that accompany the IDP and Budget as follows:

- Budget policy
- Property Rates policy
- Supply Chain Management Policy
- Debt collection policy and credit control policy
- Tariff policy
- Virement policy
- Asset Management policy

Systems - Venus system is used for expenditure and bank reconciliation.

Mabu systems – for procurement Prepaid world – Prepaid electricity sales

#### Challenges:

Poor cash –flow management as budget is not spent as approved. Disclaimer status currently issued. Nonfunctionality of Audit committee. Lack of Anti corruption strategy, and Risk management strategy. Non compliant of the financial system to Generally Recognized Accounting Practice (GRAP) standards.

Overloaded work due to vacant position.

Interventions:

To enforce internal control measures. Action plan to be developed to address AG's remarks.

Training of staff in the department

Introduction of the new-GRAP compliant Venus system

# **10 IN DEPTH GAP ANALYSIS**

The following section sketches a set of integration and alignment issues, which cut across sectors and line functions. Topical issues faced by the Municipality are raised and include the following:

Lack of security of tenure for Farm Workers in the municipal area. Majority of farm workers are evicted willy-nilly once their employment is terminated. Some of these people have worked their entire lives on the said farms and know no other home. In some cases the workers are exploited, underpaid, work overtime and public holidays including Sundays without compensation, no sick leave or any form of leave and are not registered for UIF. The situation is worse in case of illegal immigrates employed on these farms. Some are made to work without pay. Farm murders and racism are still common in the Municipal area. The Municipality in partnership with Department of Labour and NGO's need to engage the services of Labour Inspectors.

Lack of access to basic services to Farm Workers, such as, water and electricity is a serious concern. The Municipality is obliged by the Constitution of South Africa, 1996, to provide services to all residents within their jurisdiction without discrimination.

v

Racism, inequality and poverty are still rife in the Municipality. All forms of racism need to be condemned in the strongest possible way.

Although Molemole municipality is the second largest economy in CDM, for the majority of residents the formal economy is un-accessible. People who are on the margin of the economy survive on government grants, informal and survivalist economic activity, and remittance. Majority of the people in Molemole are functionally illiterate and are restricted in terms of job opportunities. Demographic data identifies that young men and women leave the municipality to find education and employment. A lack of tertiary institution in the municipal area exacerbates the unemployment situation.

People living under- serviced rural and urban areas have to survive with rudimentary form of water and sanitation services. The scattered spatial development patterns, inherited from Apartheid planning, make it particularly challenging for the municipality. Although the Municipality has achieved spectacular delivery results over the last 4 years, especially in respect of basic water provision, close to 15% of residents still draw water from rivers, dams, springs, vendors and basic sanitation is particularly lagging.

Restructuring Molemole spatial development landscape forms part of the municipality's long- term vision. Concentration of services, economic activity, and over time, settlements in rural areas must begin to guide public and private investment. The majority of residents have limited spatial access to social services and places of economic opportunity as they live in scattered settlements.

The Municipal sewerage plant need to be managed properly in terms of the regulations .The sewerage plant is not fenced, as results stray animals gain access.

The municipality faces serious water shortage due to lack of reliable water sources. It is recommended that the municipality must develop water management plans and conduct water audit. The municipality as a silence holder of electricity in Morebeng and Mogwadi has to develop awareness on energy saving mechanism, consider alternative energy sources and also conduct energy audits. The town planning processes of the municipality need to begin to use green building technologies and guidelines

# **11 MUNICIPALITY PRIORITY ISSUES**

The municipality held several meetings and forums in which the community, stakeholders, CBO's, NGO's and other related structures taking interest in development broadly participated. The following priority issues were discussed and adopted:

• Access to water

- Access to sanitation
- Roads- Access roads (tarring) and Internal roads (grader)
- Economic Development- job creation & special focus groups
- Health
- Crime prevention

- Electricity
- Housing
- Education
- Sports, Arts & Culture.
- Environmental management

# **C. STRATEGIC PHASE**

### 1. Vision

Provision of affordable and sustainable services above RDP standards.

### 2. Mission

To provide essential, affordable quality services to communities efficiently and effectively in a transparent and accountable manner.

### 3. Values

The following values are espoused by council to guide the delivery of service:

- Integrity
- Transparency
- Excellence
- Accountability
- Equity
- Trust

# 4. DEVELOPMENTAL OBJECTIVES

According to section 26(c) of the Municipal Systems Act, 2000 (Act 32 of 2000) the Integrated Development Plan must reflect, "the council development priorities and objectives for its elected term of office, including its local economic development, aims, objectives and its internal transformation needs". The definition of objectives provides direction to the planning and implementation process.

### The following are municipal developmental objectives:

- By 2015 50% of people in Molemole will have access to improved road infrastructure
- To improve the health standard by 2012
- To improve revenue generation of the municipality by 5% per annum
- To ensure maximum community and stakeholder's participation in municipal affairs
- To facilitate for the optimum reduction and curbing of the crime levels by 2012...
- To have less people infected by HIV/AIDS by 2015
- To provide affordable, clean and portable water above RDP standards to 100% of the population by 2010.
- To manage conservation and protection of the environment to ensure socio-economic development by 2012.
- To achieve 100% employment equity target by 2011
- Increase access to free basic water services by 10% per year
- Increase provision of sanitation service by 10% per year.
- To improve access to sports facilities to 70% of the population by 2010.
- To create and promote Local Economic Development initiatives in the SMME sector.
- To increase job creation by 10% on an annual basis.
- To provide electricity to 100% of the population by 2011.
- To have 10% of Molemole's access roads tarred by 2010
- To increase the level of communication within the municipal area in case of disaster.

# 5. OBJECTIVES AND STRATEGIES FOR EACH PRIORITY ISSUE

Development prioritissues	y Priority areas	Objectives	Strategies	Projects	Key performance indicators
	Spatial Development Framework	To ensure that there is spatial accessibility of services and places of economic opportunity for most residents, and encourage integrated delivery across the spheres of government by 2011	Review SDF and use it to engage sector departments to guide where they deliver infrastructure and services Public transport intervention to support mobility and access To ensure that there is spatial accessibility of services and places of economic opportunity for most residents, and encourage integrated delivery across spheres of government by reviewing the SDF. Partnerships with Sector departments and the private sector on strategic planning and implementation. Alignment of service delivery and NGDS, PGDS, SDF Alignment of growth points in the Municipality	Review SDF	Reviewed SDF
	Integrated Development Planning	To ensure that there is a well reviewed and coordinated IDP that is aligned to all government programmes and policies by 2011	To develop and review the IDP that is aligned to the NSDP, PGDS, SDF and other government policies To coordinate the integrated development planning	Review the IDP	Reviewed IDP
	Access to Water and Sanitation	To improve the health of all people in Molemole who	Acquiring a source of bulk water. Installation of metered water	Water reticulation Electrification of	Daily allocation of water to communities. Electrified water pumps.

Development priority issues	Priority areas	Objectives	Strategies	Projects	Key performance indicators
		are affected by poor quality of water and sanitation by 2011	pipes/taps. Secure water pumps machines.	water pumps Extension of	Functional boreholes.
			Integrated water scheme. Alternative sources of water such as water harvesting Rehabilitation of existing	reticulation & rehabilitation of boreholes	Availability of purified water. Quarterly awareness campagns.
			boreholes Provision of more water tanks	water purification	Equipped boreholes.
			Put system in place for machine operations Extra water trucks	Awareness campaigns on water conservation	
			Saving water Formulating water steering committee	Reviving, drilling and equipping boreholes and install water	Availability of tanks, pipes and taps.
			Identify villages where there are water problems. Water reticulation	meters in all households	
				Installation of water tanks, pipes and taps	
Secure Living Conditions	Access to energy	To provide all the people in the Municipal area with electricity on sustainable basis	Engage ESKOM and Capricorn District Municipality on fast tracking of free basic electricity Expand financial resources for energy infrastructure Explore alternatives sources of energy	Extend coverage	Increased number of households having access to energy services
	Roads and Transport	By 2012 50% of the villages in Molemole should have improved mobility to daily	Re-gravelling of and maintenance of internal access roads. Establish of the traffic station at Mogwadi.	Re-gravelling of internal streets Tarring of main roads	Improved roads.
		destinations for social and economic activities.	Placement of speed humps and deployment of scholar patrols Municipality (CDM) allocate funds for ward 5 main road	Building of Culverts of bridge construction Undertaking EPWP Projects (Road	

Development priority issues	Priority areas	Objectives	Strategies	Projects	Key performance indicators
			Community to fell trees in the streets Communicate with municipal stakeholders Identify bad roads in the ward Maintenance of access roads CBP- community based road maintenance Establishment of traffic station at Mogwadi	Construction) Skills development programmes on Road construction Rehabilitation of roads Re-gravelling and grading of internal roads Tarring of roads & building bridges Provision of transport	
Healthy and Dignified People	HIV / AIDS	To have 10% less people infected by HIV/AIDS by 2011.	Building of new Health centersConducting awareness campaigns on Health services.Reduction of teenage pregnancy Prevention of infectious diseases Reduction of ill treatment of patients by nursesIncrease adherence of Batho- pele principles by the Dept. of Health and Social Development primary health care education/awareness	in other villages. Re-establishment of Clinic Committees Capacitating of clinic committees Awareness campaigns on health services Assessment and monitoring of health services Consultation with clinic and hospital management and awareness campaigns about cholera, TB, epilepsy and high blood pressure	Reduced new HIV / AIDS infections Reduced teenage pregnancy Established Clinic Committees

Development	priority	Priority areas	Objectives	Strategies	Projects	Key performance indicators
					Dissemination of information in terms of HIV/AIDS and other diseases	
		Health and Social Facilities	To ensure that there is improved access to health and social facilities to all people in the Municipality by 2011	Facilitate the provision of health care facilities to communities in partnership with the department of health and social development. To facilitate and coordinate availability of sustainable and accessible health	Health Education on Water Borne Diseases, Usage and Sanitary to communities Monitor and Evaluate incidence and Morbidity of communicable diseases Monitor and Evaluate of Community Development Projects	Completed Health and Social infrastructure
		Sports and Recreational Facilities	To ensure access to sports facilities by 2012	Renovations of sports facilities and establishing new ones and existing arts, culture and community facilities. Facilitation of library and museum facilities. Promote the participation and preservation of arts & culture amongst the people of Molemole Establish partnership with the Department of arts, sports and culture on the provision of facilities	Build new sports facilities Renovate dilapidated sports facilities	Renovated and well constructed sports facilities
		Environmental Management	To manage the conservation and protection of the environment in order to ensure all	Promote the effective and efficient management of waste Ensure that the diverse cultural heritage of the	Botlokwa waste management project Mohodi waste management project	Reviewed Environmental management plan

Development priority issues	Priority areas	Objectives	Strategies	Projects	Key performance indicators
		people in Molemole have sustainable livelihoods by 2011	Municipality is preserved, protected and enhanced	Mangtata waste management project	
	Road Infrastructure	To have 10% of Molemole's access roads tarred by 2010.	Partnership with business to source funds	Paving of existing access roads	Paved Access roads
Educated People	Education	To increase level of literacy by 50% among the children of school going age by 2012.	Support back to School and culture of learning campaign To coordinate the provision of education facilities Establish partnership with the Department of Education to facilitate greater accessibility of facilities and services	Rehabilitation and conversion of unused buildings into Schools Applying for Bursaries Establish ABET, FET Centers and Primary School Decrease rate of school drop-out Improved literacy level among the community	Rehabilitated schools. Awarded bursaries. Established ABET,FET centers and primary schools. Reduced rate of drop-outs. Increased literacy.
Financial Security	Economic Development	By 2012 Molemole Municipality will have increased financial security by 10%.	Mobilize youth to take active role in emerging businesses, co-operatives and projects. Employing local people in the implementation of projects. Reduction of unemployment by initiating income generating projects Erection of new project Funding of projects Provision of equipments for farming	Building infrastructure to market existing projects Establishment of cooperatives Initiation of income generation projects Provision of equipment for farming	

Development priority issues	Priority areas	Objectives	Strategies	Projects	Key performance indicators
			Government must create jobs for the unemployed	Access to loans	
		To create an environment that stimulate economic growth and development in the next 3 years	Implement sustainable LED strategy Forge partnership with National, Provincial and Private sector Ensure access to information and market opportunities	Promote the Municipality as a tourism destination Development of Skills Development strategy Review LED strategy	Reviewed LED strategy
	Financial Viability	To improve revenue generation by 5% annually. Aligning infrastructure investment plan to the budget to close the gap between CAPEX and OPEX to comply with 60:40 ratio standard	Revenue collection strategy Expenditure management Compilation of Annual Financial Statements(AFS)	Revenue Enhancement Strategy	Reviewed Revenue enhancement strategy
Good governance	Communicatio n	To increase access to communication services to 95% of the community by 2011	Consultation with all stakeholders for service delivery and public and private investment	Community to attend Council meetings Imbizos IDP/ Budget hearings	Sufficient attendance of meetings.
Secure Living Condition	Safety and Security	By 2012 all communities in Molemole should have access to adequate houses with clean water and sanitation,	Formation of Satellite Police station Police visibility 24 hrs in wards Involvement of Community Policing Forum(CPF) Ward members reporting	Provision of security at pay points Establishment of Community Police Forum	Reduced incidents of crime. Functional CPF.

Development priority issues	Priority areas	Objectives	Strategies	Projects	Key performance indicators
		electricity, clean environment and waste management and should have reduced crime rate.	cases and blowing whistles Ward members to reduce crime among themselves Municipality putting high mast lights in our wards Commitment from residents to fight crime Awareness campaigns Reporting crime Increase safety and security among the community	Capacitating of CPF Crime prevention campaigns Assessment and monitoring Installation high mast lights	
Dignity	Good Governance.	To ensure good governance by the Municipality, which will result in improved dignity of residents by 2012	<ul> <li>Regular reporting</li> <li>Submit Audited Financial statements</li> <li>Performance Management</li> </ul>	Audit committee Performance Management System	Functional Audit Committee Functional Performance Management System
	Access to emergency services	To ensure establishment of additional call points by 2011	Facilitate the establishment of communication network within our municipal borders	Communication forum	Improved image of the municipality
			Collaborate with CDM for the establishment of emergency service centres	Foster partnership with CDM	Established Emergency Service centre
Disaster management		To ensure systematic approach on issues relating to disaster by 2011.	Developing disaster management plan	Research on Disaster Management	Availability of Information
		To ensure that communities have knowledge about issues of disaster management by 2012.	Conduct disaster management campaign in all villages	Awareness Campaigns	Reduced number of disaster incidents

Development priority issues	Priority areas	Objectives	Strategies	Projects	Key performance indicators
Public Participation	Ward Committees	To ensure enhanced stakeholder participation in IDP process by 2011.	Capacitate ward committees	Two training sessions for each ward committee	Functional ward committees.
Institutional Transformation	Human Resource	To have a credible HR strategy by 2011.	Drafting of HR strategy	Research on HR Strategy	Draft HR Strategy
		Implement employment equity plan	Drafting of Employment Equity Plan	Submission of the plan to Department of Labour	Implementation of the plan
		Integrate HIV/AIDS programmes in wellness programmes for Operational and HRD systems	Integrate National and Provincial Programmes	Partner with Stakeholders	Reduced number of infections
		Ensure that the Organizational structure is aligned to the IDP			
	Performance Management System	To roll out PMS to the entire organization by 2011	Drafting of PMS policy	Implementation of PMS policy	All staff assessed quarterly
	Community Based Planning	To build innovative and sustainable partnerships for development and create conducive conditions for community partnerships by 2011	Consultation with stakeholders for service delivery and public and private investment.		
Special focus group		To ensure empowerment of gender, youth, disabled and aged groups	Integrate the special groups programmes into internal policies and programmes	Mainsreaming of Special focus issues	Compliance with national targets

### D. PROJECT PHASE

### 1. Capital Investment Plan. Projects by Molemole Municipality

Project No.	Project Name	Capital Inve	stment Financi	al Year			Source of Funding	EIA
		2010/ 2011	2011/2012	2012/2013	2013/ 2014	2014/ 2015		Yes/No
		LOCAL	ECONOMIC	DEVELOPME	NT	•		1
LED-01	Letswatshemong Poultry Project	100,000,00					MLM	NO
LED-02	Mohodi Arts Project	600,000,00					MLM	NO
LED-03	Stone Crushing & Sand Mix Project		5,000,000,00				MLM	
LED-04	Establishment of Household Detergent Factory		2,500,000,00				MLM	
	T actory	l(	L COMMUNITY :	SERVICES			IVILIVI	
COM-01	Refuse Bins	500,000,00					MLM	No
COM-02	Ramokgopa Park		1,000,000,00	2,000,000,00			ML M	
COM-03	Phasha Pre-School						MLM	
COM-04	Makgato Pre-School	1,700,000,00					MLM	
COM-05	Boulast Pre-School	100,000,00					MLM	
COM-06	Carports in Morebeng and Mogwadi		1,000,000,00	1,000,000,00			MLM	
COM-07	Renovation of Nthabiseng Hall	300,000,00					MLM	
COM-08	Westphalia Community						MLM	

Project No.	Project Name	Capital Inves	stment Financia	al Year		Source of Funding	EIA
	Hall						

		BASIC S	ERVICES- Roa	ads Infrastructu	ıre-			
Project No.	Project Name	Capital Invest	tment Financi	al Year			Source of Funding	EIA
		2010/ 2011	2011/2012	2012/2013	2013/ 2014	2014/ 2015		
TECH-01	Ramokgopa to Eisleben	514,618.07					MLM	Yes
TECH-02	Madikana to Matipane Road	4,349,622.00					MLM	Yes
TECH-03	Mogwadi Traffic Road	2,995,060.93					MLM	Yes
TECH-04	Paving of Internal Streets in Mogwadi		2,500,000.0 0	2,500,000.00				
TECH-05	Paving of Internal Streets in Morebeng		2,500,000.0 0	2,500,000.00			MLM	
TECH-06	Paving of Internal Streets in Nthabiseng						MLM	
		В	BASIC SERVIC	ES- Water				
TECH-07	2000L Jojo Tanks	400,000.00						
		BASI	C SERVICES-	Public Facilities				
TECH-08	Mogwadi New Municipal Offices	2,313,099					MLM	No
			SIC SERVICE	S- Electricity				
TECH-09	Morebeng, Ramokgopa,N1 & Capricorn Park Highmast	400,000.00					MLM	
TECH-10	Mogwadi & Mohodi Highmast	500,000.00					MLM	
		0	CORPORATE S	SERVICES		·		
CORP-01	Electronic Access Control System		500,000.00				MLM	No

# 2. PROJECTS TO BE IMPLEMENTED BY MOLEMOLE MUNICIPALITY WITH OPERATIONAL BUDGET

Project No	Project Name	Capital Inves	Capital Investment Financial Year					EIA
		2010/ 2011	2011/2012	2012/2013	2013/ 2014	2014/2015	Funding	Yes/ No
	MUNICI	PAL TRANSF	ORMATION A	AND ORGAN	ISATIONA	L DEVELO	PMENT	
MTOD- 01	Audit Committee Expenses	20, 000,00	22,000,00	24,200,00			MLM	
MTOD- 02	Audit Fees External	1,100,000,00	1,210,000,00	1,331,000, 00			MLM	
MTOD- 03	Strategic Planning Expense	50,000,00	55,000,00	60,500,00			MLM	
MTOD- 04	IDP Expenditure	250,000,00	275,000,00	302,000,00			MLM	
							MLM	
			BASIC	<b>C SERVICES</b>				
MBS-01	Free Basic Electricity	1,500,000,00	1,650,000,00		1,815,000,0	0	MLM	
	· · · · · ·	GOOD GO	VERNANCE A	AND PUBLIC	<b>PARTICIP</b>	ATION		
GGPP-01	Youth	70,000,00	77,000,00	84,700,00			MLM	
GGPP-02	Women's Day Celebrations	40,000,00	44,000,00	48,400,00			MLM	
GGPP-03	- HIV/AIDS	40,000,00	44,000,00	48,000,00			MLM	
GGPP-04	Disability Programmes	20,000,0	22,000,0	24,000,00			MLM	
GGPP-05	Mayors Excellence Awards	50,00000,	55,000,00	60,500,00			MLM	
GGPP-06	Public Participation	180,000,00	198,000,00	198,000,00			MLM	
GGPP-07	Ward Committee	150,000,00	165,000,00	181,000,00			MLM	75

	Expense					
GGPP-08	Public Participation	80,000,00			MLM	
	Equipments					

### 3. PROJECTS TO BE IMPLEMENTED BY CAPRICORN DISTRICT MUNICIPALITY

Project Number	Project Description	Financial Ir	westment Yea	ırs	Location	Implementing Agent	Require EIA
		2010/2011	2011/2012	2012/2013			Yes/ No
			WATER PRO	DJECTS			
MW- 01	Mogwadi RWS	2 500 000			Mogwadi	CDM	Yes
MW-02	Botlokwa (Matseke, Maphosa and Polata	1 100 000			Botlokwa	CDM	Yec
MW-03	Brussels, Westphalia, Bouwlust	2 500 000			Brussels, Westphalia, Bouwlust	CDM	
MW-04	Nthabiseng Ground Water inprovement	2 200 000			Nthabiseng	CDM	
MW-06	Nthabiseng Capricorn Park	1 900 000			Nthabiseng	CDM	Yes
MW-07	M West Ind GWS Bulk water supply	2 200 000				CDM	
MW-08	Bouwlust Borehole development	900 000			Bouwlust	CDM	Yes
MW-09	Mogwadi Borehole development (Rita/Bethesda Borehole)	1 500 000			Rita/Bethesda	CDM	Yes
MW-10	GWS Makgalong A & B,Triest & Lissa. Equip boreholes and water meters. Provide electrical connection. Install 1,3km bulk main at Lissa	2 300 000			Makgalong, Triest & Lissa	CDM	Yes
MW-11	Eisleben	3 000 000			Eisleben	CDM	

Project Number	Project Description	Financial In	Financial Investment Years			Implementing Agent	Require EIA
		2010/2011	2011/2012	2012/2013			Yes/ No
MW-12	Ramokgopa RWS(Ga-	1 700 000			Ramokgopa	CDM	Yes
	Joel, Ramoroko) Bulk						
	water supply & storage						
		SA	<b>ANITATION P</b>	ROJECTS			
SAN- 05	Molemole Rural Household Sanitation	6 850 000				CDM	Yes
MS- 06	Mogwadi Ext 4 Sewer reticulation	5 000 000			Mogwadi	CDM	Yes
			<b>ROADS PRO</b>	JECTS			
ROAD-01	Fire Station Access						
	Road	2 500 000				CDM	Yes
	·		PUBLIC TRA	NSPORT	•		·
TRANS-01	Transport Shelters	200 000				CDM	
			ELECTRI	CITY			
EN-04	Transfer to Molemole (600)	3 000 000				CDM	
	<u> </u>	ENVIR	ONMENTAL N	<b>MANAGEMEN</b>	T		·
CEM-03	Establishment of a landfill site in Molemole	11 875 000				CDM	Yes
		LOCAL	ECONOMIC I	DEVELOPME	NT		

### 4. PROJECTS TO BE IMPLEMENTED BY SECTOR DEPARTMENTS

Project Number	Project Description	Financia	al Implementat	ion Plan	Implementing Agent	Location	EIA Yes/ No
		2010/ 2011	2011/ 2012	2012/2013			
		DEPARTM	ENT OF AGRI	CULTURE			
AGR- 13	Irrigation Scheme for Devonia Farm			18 700	Dep. Of AGR	Devonia	Yes
AGR- 21	MAPPs Farming Project	700 000			Dep. Of AGR	Ga- Maponto	Yes
AGR- 25	Mmatshehla Farm	700 000			Dep. Of AGR	1	Yes
AGR- 26	Mmabatho Farming Project	700 000			Dep. Of AGR		Yes
AGR- 45	Ragole Vegetable	500 000			Dep. Of AGR & IDT		Yes
AGR- 46	Ke a lema Trust		500 000		Dep. Of AGR		Yes
AGR- 47	Burp Veg Project			500 000	Dep. Of AGR		Yes
AGR- 48	Stetin Veg Project			500 000 ( 2014)	Dept. of AGR		Yes
AGR- 49	Mangata Poultry			500 000 (2015)	Dept. of AGR		Yes
AGR- 81	Construction of crushpens				Dept. of AGR		Yes
AGR- 82	Construction of dipping tanks				Dept. of AGR		Yes
	DEP	ARTMENT OF	SPORT, ART	S AND CULTU	JRE		1
A&C-01	Talent search in Music(All local municipalties in the District	700,000.00			DSAC		
A&C-02	Sports: Implementation of legacy projects(All municipalities in the District)	4,420,800.00	4,686,048.00	4,920,350.40	DSAC		
A&C-03	Identification and Support of High performance athletes(All LM in the District)	60,000.00	66,000.00	72,600.00	DSAC		
A&C-04	Sports management skills	502,325,00	552,558,00	607,813,00	DSAC		

Project Number			al Implementat	ion Plan	Implementing Agent	Location	EIA Yes/ No
		2010/ 2011	2011/ 2012	2012/2013			
	Development and nurturing(All LMS CDM)						
A&C-05	Establishment and transformation of Institutional structures (All LMS CDM)	20,000,00	30,000,00	40,000,00	DSAC		
A&C-06	Implementation of 2010 World Cup Legacy programme (All LMS CDM)	1,088,474,00			DSAC		
A&C-07	Support of Provincial Sport Federations (All Municipalities in the Province)	2,000,000,00	2,500,000,00	3,000,000,00	DSAC		
A&C-08	Premiers Half marathon (All LMS CDM)	150,000,00	200,000,00	250,000,00	DSAC		
A&C-09	Leagues (All LMS CDM)	450,000,00	500,000,00	550,000,00	DSAC & Federations		
A&C-10	Competitions (All LMS CDM)	800,000,00	880,000,00	970,000,00	DSAC& Federations		
A&C-11	School Sport Mass Participation (All LMS CDM)	1,532,00	2,498,00	3,747,00	DSAC		
A&C-12	Siyadlala Mass Participation (All LMS CDM)	1,926,00	2,889,00	4,333,00	DSAC		
		DEPARTN	IENT OF EDU	CATION			
	DEPART	L MENT OF HEA	LTH AND SO	L	 		
DHSD- 7	Mohodi Clinic	10 700 000			DHSD	Mohodi	Yes

	DE	PARTMENT O	F ROADS AN	D TRANSPOR	T		
RAL-529	D3332 Ngoesheng to	22,716,000,00				RAL	Yes
	Mmadigorong to						
	GaMarbana to GaKolopo						
	to Kanana 50 km						
EPWP 1	Upgrade 3 km access road	6,362,000,00				DORT	Yes
	to Mohodi clinic D1200						
	DEPARTMENT OF LAND AFFAIRS						
DLA-01	Rapholo (Recapitalisation	47,300,00				DLA	No
	Project)						
DLA-02	Mmakgare(Recapitalisation	296,856,00				DLA	No
	Project)						

### **5. INTEGRATION PHASE**

### 1. OPERATIONAL STRATEGIES

The table below show all sector plans required for compliance with IDP compilation

In Process	Developed	Not Developed
Led Strategy	Spatial Development Framework	
Integrated Transport Plan		
Disaster Management Plan		Integrated human Resource
		Development strategy
Land Use Management System	Policy on HIV/Aids	Performance Management System
Indigent Policy		5 Year Investment Development Plan
	Customer Care and Client Services	Energy master Plan (Electricity)
	Service Standard	Housing Plan
	Employment Equity Plan	Integrated Waste Management Plan
	Skills Development Plan	
	Credit Control and debt Collection	
	Policy	
	Procurement Policy	

### 2. SPATIAL DEVELOPMENT FRAMEWORK

#### a. **INTRODUCTION**

Molemole Municipality Spatial Development Framework (SDF) was developed as a legal requirement in terms of the Local Government Municipal Systems Act, 2000, that each municipality must have a SDF.

The purpose of Molemole SDF if firstly to assess the position of Molemole from a District, Provincial and National perspective and secondly to serve as a guide for the municipality in order to ensure that the SDF of Molemole Municipality links to the overall development perspective of Capricorn District Municipality. The main objective will therefore be to ensure that Molemole Municipality contributes towards the orderly spatial structure of the District and Limpopo province. The SDF should inform all department, municipalities and parastatals with regard to decision on the provision of bulk infrastructure development, macro land-use planning, housing provision programme, schools, that is all capital investment projects.

#### b. Land Use Management Scheme

Spatial planning has two dimensions namely. SDF (proactive, forward or strategic planning and land use management (LUMS) of control system). LUMS is acknowledged as the mechanism used for administration and execution of the spatial development framework in order to ensure the municipality desired spatial from through addressing property of land use right at a level of each property/erf. It is thus the day-to-day administration. The LUMS must be policy-led within the parameters set by the spatial development framework, land use policies, other policies and strategies of the municipality.

#### c. Hierarchy of settlement in Molemole

The basic element of a spatial pattern comprises nodes networks and area, which in their turn are made up of macro land-use, such as, Settlement (for example, residential, and business land-uses), agricultural areas, mining areas conservation areas and communication or transport networks. Growth points (first order are towns or villages or a group of villages located relatively close to each other where some form of economic, social and institutional activities and a substantial number of people are usually found. The growth points seem to be a natural growth potential, but do not develop to their full potential due to the fact the capital investments are made on adhoc basis without any long-term strategy for the area as a whole. The Botlokwa area, especially at Mphakane, Mogwadi and Morebeng are regarded as first order settlements.

Population concentration (Second order settlement) are towns or villages or a group of villages located close to each other, which have virtually no economic base, but a substantial number of people are located at these villages. These population concentrations are mainly located adjacent to tarred toads or intersections of main routes, which provide accessibility to job opportunities. These nodes should also be given priority in terms of infrastructure provision with higher level of services, although not at the same level as growth points Ramokgopa, Mohodi and Eisleben are considered second order settlements.

The third order settlements exhibit some development potential based on population growth, servicing function potential, and a limited economic base. These settlements usually have 5000 people or more. They do not form part of any cluster, and are relatively isolated in terms of surrounding settlements. The potential for self-sustained development growth is also limited by the lack of development opportunities. Mangata, Ga-Phasha, Sekakane, Matipane, Sekonye are classified as third order settlement.

The fourth order settlement are grouped together by the fact that by far the majority are very small (less than 1 000 people) and are rural settlement, which are only functioning as residential area with no economic base. The potential for future self-sustainable development of these settlements are therefore extremely limited. Ga-Moleele, Lissa and Schoengesig are example of fourth order settlement.

#### d. Development Trends

- The majority of the municipality area is rural in nature.
- The existing settlements display a fragmented pattern throughout the area, with the largest concentration of settlements adjacent or in close proximity to the Major routes.
- Settlement, economic and tourism activities are located along major routes.
- Land use management by traditional authorities have a negative impact on security of tenure.
- Potential exist for agriculture tourism, retail, mining and SMME development in the area.
- Uncontrolled land development occurs.
- There is a lack of sufficient social services.
- Infrastructure such as roads, water and sanitation posses to be a great concern.
- Negative environmental aspects is affecting the quality of communities (deforestation, overgrazing and pollution of underground water sources)
- The inadequate provision of dumping sites.

#### 3. Molemole Municipality's Land- Use Management System

Land –Use Management System or development control has been seen as having two primary rationales. The first is the aversion towards uncontrolled development of land and the second is the promotion of particular types of desirable land development.

The aversion to uncontrolled development is motivated by a number of concerns, the precise mix of which is determined by particular social, economic and political contexts of different places. These concerns include the following:

- Environmental concerns: uncontrolled development of land can have adverse effects on the natural habitats, cultural landscape and air and water quality.
- Health and safety concerns: uncontrolled development can lead to overcrowding and unsafe building construction. Certain land uses can be detrimental to the health and safety of neighbors.
- Social control : the control of land uses and building types has long been a means of exerting social control, particularly through the exclusion of certain types of person, household or economic activity from certain areas through the application of particular development controls limiting, for instance, plot sizes, plot coverage and home industries.
- Efficiency of infrastructure provision and traffic management: granting development permission should be coupled with the

provision of adequate infrastructure and traffic management.

- Determination of property values for the purpose of rating: the market value of land is the basis on which property valuation is determined.
- Aesthetic concerns: the control of land enables government to prescribe certain design parameters for buildings.

The need to promote desirable development is also driven by a number of different concerns:

- The land development needs of the market seldom match precisely the social and political needs of government.
- Investment promotion: changing the applicable land- use management is often seen as a prerequisite for attracting certain types of investment to certain areas.

### 4. Molemole Integrated Environmental Management Plan

Molemole Municipality's IEMP forms part of the IDP. It therefore provides a municipality with a decision support tool to evaluate the outcomes of the IDP process in terms of its environmental implications. All municipalities are required to formulate an Integrated Environmental Programme to ensure that environmental considerations are truly integrated with the outcomes of the IDP process (Chapter 5 of the Local Government: Municipal Systems Act (32 / 2000). It is imperative that the Municipality has access to sufficient environmental information to allow for strategic and project level development planning. The IEP contributes towards sustainability and a healthy environment by ensuring the following:

- That the strategic environmental issues are identified and that potential environmental requirements for future projects are taken into account during decision-making.
- That opportunities and limitations presented by the environment of a region is taken into account and that assessment of current and planned activities from a regional perspective is undertaken.
- That a tool is provided to planners and managers to be used to optimise all development strategies as far as environmental requirements are concerned.

# ANNEXURES

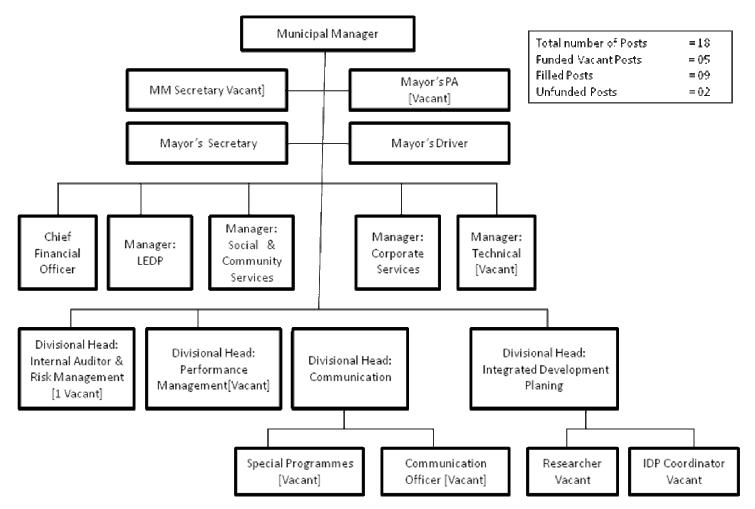
Organizational structure

# organizational Structure

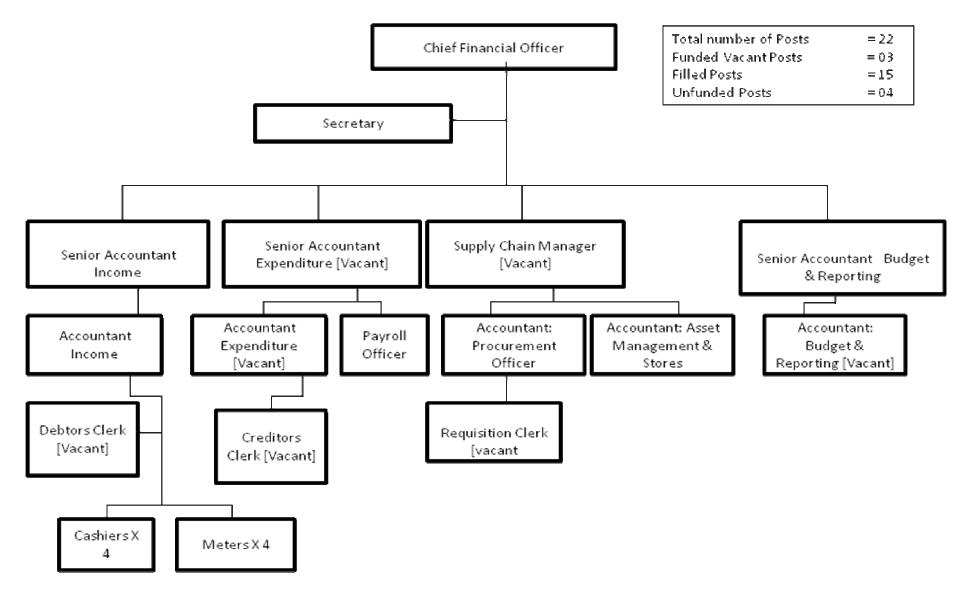


Total Positions	= 214
Total Filled	= 142
Total Funded Vacant Posts	= 46
Total Unfunded Posts	= 26
% of Vacant Post to Total Posts	= 34%

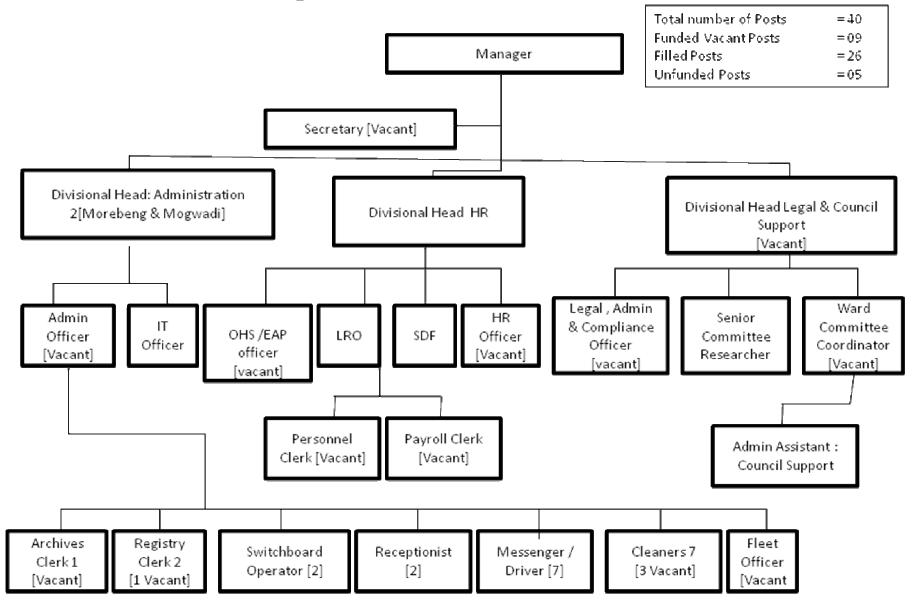
# Municipal Manager

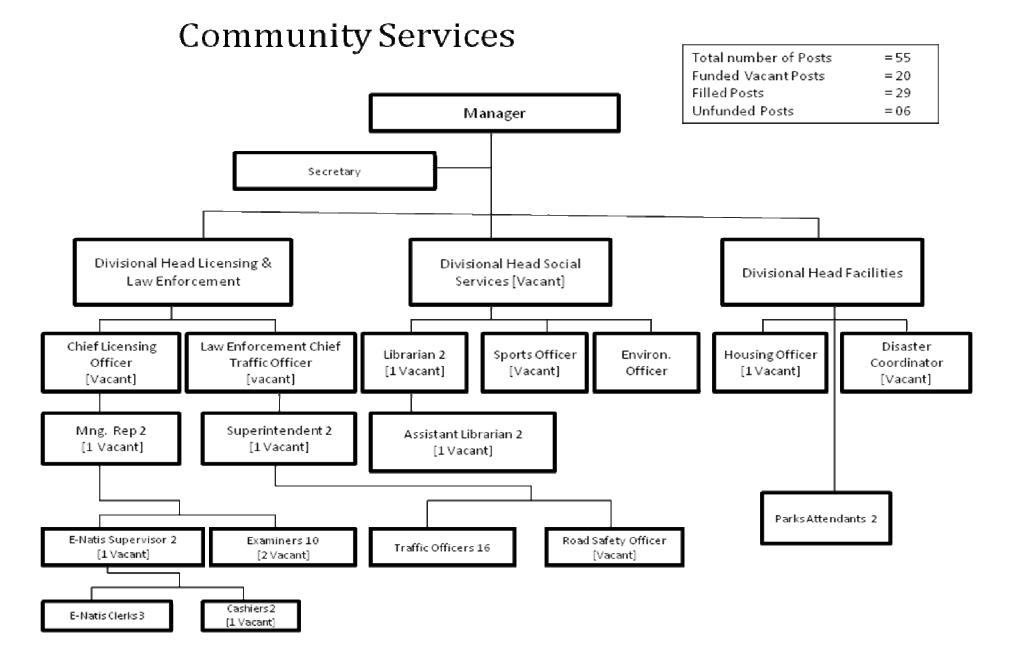


# Budget & Treasury

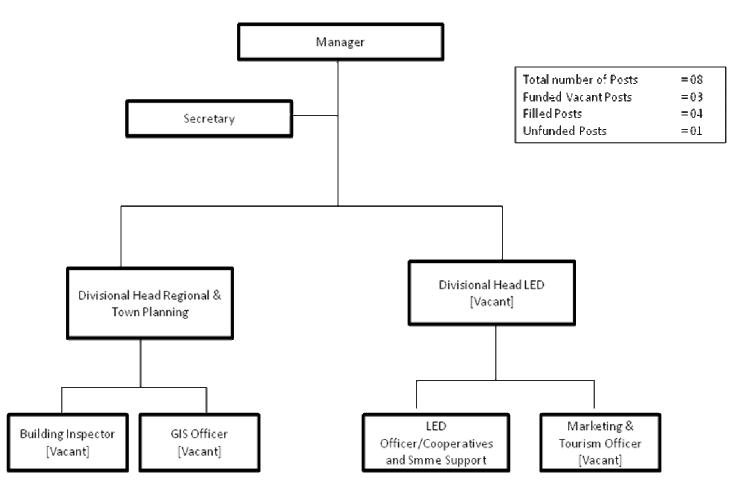


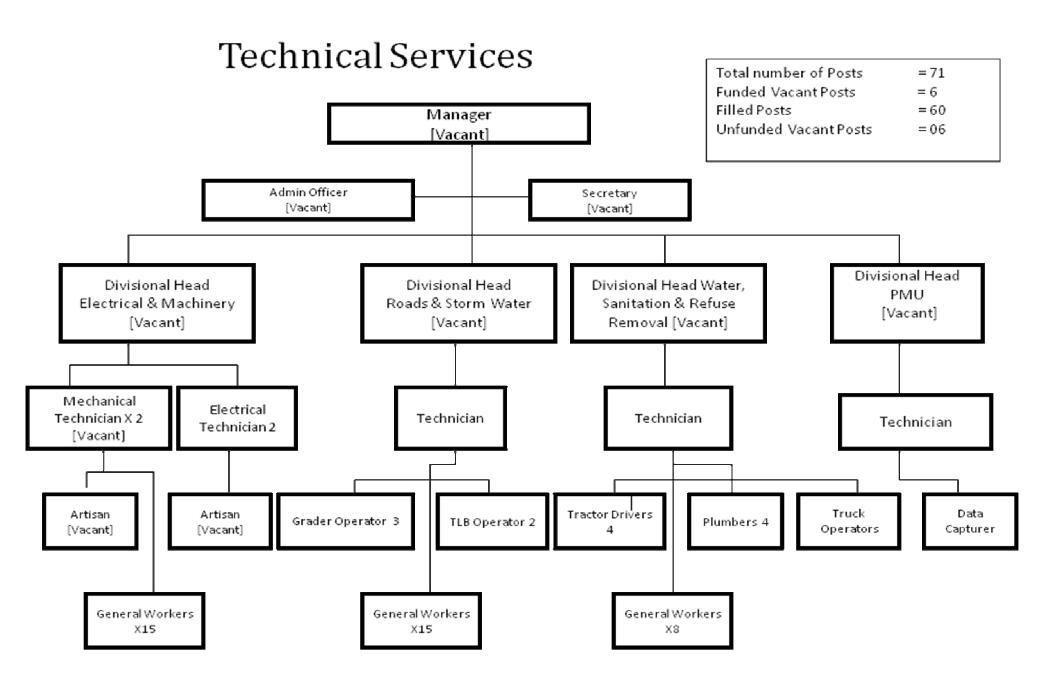
## **Corporate Services**





# Local Economic Development & Planning





Description	Budget/OpenBal	Draft Budget 2010/2011	Budget 2011/2012	Budget 2012/2013
BUDGET & TREASURY				
UNBUNDLING OF FIXED ASSETS: MSIG	200,000.00			
		-		
SUB-TOTAL CAPITAL EXPENDITURE	200,000.00			
CORPORATE SERVICES		-	-	-
PERFORMANCE MANAGEMENT SYSTEM - MSIG	80,000.00			
ELECTRONIC ACCESS SYSTEM - MSIG			500,000.00	
IT NETWORK : MSIG	300,000.00		200,000.00	
SUB-TOTAL CAPITAL EXPENDITURE	380,000.00	_	500,000.00	-
		-	500,000.00	-
PLANNING AND ECONOMIC DEVELOPMENT				
MINERAL SCANNING	400,000.00			
STONE CRUSHING & SAND MIX PROJECTS - ECON DEV DEP			5,000,000.00	
TOWNSHIP ESTABLISHMENT DENDRON				
EXT.6 TOWNSHIP ESTABLISHMENT DENDRON		-		
EXT.7				
ESTABLISHMENT OF HOUSEHOLD DETERGENT FACTORY		_	2,500,000.00	
ESTABLISHMENT OF CHICKEN BROIL:			_,_,_,_,,,,,,,,,,,,,,,,,,,,,,,,,,,,,,,,	
LETSHWATSHEMONG		100,000.00		
MOHODI ARTS AND CRAFTS		600,000.00		
SUB-TOTAL CAPITAL EXPENDITURE	400,000.00	700,000.00	7,500,000.00	-
			.,,	
COMMUNITY SERVICES				

*Project Capital Expenditure for 2010 to 2011 Financial Year* 

Description	Budget/OpenBal	Draft Budget 2010/2011	Budget 2011/2012	Budget 2012/2013
RAMOKGOPA PARK - MIG	-		1,000,000.00	2,000,000.00
PHASHA PRE-SCHOOL			1,000,000.00	2,000,000.00
MAKGATO PRE-SCHOOL	-	1,700,000.00		
BOULAST PRE-SCHOOL		100,000.00		
<b>RENOVATION OF NTHABISENG HALL</b>		300,000.00		
CARPORTS IN MOREBENG AND MOGWADI			1,000,000.00	500,000.00
WESTPHALIA COMMUNITY HALL - MIG				
REFUSE BINS		500,000.00		
	-	<b>a</b> (00,000,00		
SUB-TOTAL CAPITAL EXPENDITURE	-	2,600,000.00	2,000,000.00	2,500,000.00
ROADS AND STORMWATER				
RAMOKGOPA EISLEBEN GRAVEL TO TAR ROAD	6,165,410.00	514,618.07		
MOGWADI TRAFFIC ROAD PROJECTS	4,638,761.00	2,995,060.93		
MATIPANA TO MADIKANA GRAVEL TO TAR	6,923,796.00	4,349,622.00		
MOGWADI COMMUNITY HALL	840,264.00			
EISLEBEN COMMUNITY HALL	158,707.00			
PAVING OF INTERNAL STREETS IN MOGWADI - MIG			2,500,000.00	2,500,000.00
PAVING OF INTERNAL STREETS IN MOREBENG - MIG			2,500,000.00	2,500,000.00
PAVING OF INTERNAL STREETS IN NTHABISENG - MIG				
CONSTRUCT OF MOGWADI MUN. OFFICES: MIG		2,313,099.00		
COMPACTOR TRUCKS: CDM	1,800,000.00			
SUB-TOTAL CAPITAL EXPENDITURE	20,526,938.00	10,172,400.00	5,000,000.00	5,000,000.00
ELECTRICITY AND MACHINERY			,,	,,
MOREBENG & CAPRICORN HIGHMAST		400,000.00		

MOGWADI HIGHMAST		500,000.00		
Description	Budget/OpenBal	Draft Budget 2010/2011	Budget 2011/2012	Budget 2012/2013
<b>REPAYMENT TO CDM: INEG - ESKOM</b>	594,800.00			
SUB-TOTAL CAPITAL EXPENDITURE	594,800.00	900,000.00	-	-
WATER, SANITATION AND REFUSE				
PURCHASING OF JOJO TANKS	-	400,000.00		
SUB-TOTAL CAPITAL EXPENDITURE		400,000.00		
SUD-TOTAL CALITAL EXIENDITORE	-	400,000.00	-	-
TOTAL CAPITAL BUDGET	22,101,738	14,772,400	13,000,000	5,000,000
CAPITAL FUNDING				
MIG		11,072,400.00		
INEP				
MOLEMOLE		3,700,000.00		
CDM FUNDING				
TOTAL CAPITAL FUNDING		14,772,400.00	-	_

Medium Term Expenditure Framework 2010 - 2013